15544 Central Avenue NE Ham Lake, Minnesota 55304 (763) 434-9555

info@ci.ham-lake.mn.us

CITY OF HAM LAKE CITY COUNCIL AND ECONOMIC DEVELOPMENT AUTHORITY AGENDA APRIL 1, 2024

- 1.0 CALL TO ORDER 6:00 P.M. Pledge of Allegiance
- 2.0 PUBLIC COMMENT
- 3.0 SPECIAL APPEARANCES/PUBLIC HEARINGS None
- 4.0 CONSENT AGENDA

These items are considered to be routine and will be enacted in one motion. There will be no separate discussion of these items unless a Councilmember or citizen so requests, in which event the item will be removed from the Consent Agenda and considered in normal sequence. (All items listed on the Consent Agenda are recommended for approval.)

- 4.1 Approval of minutes of March 18, 2024
- 4.2 Approval of claims
- 4.3 Approval of the Ham Lake Member City Grant Agreement with Twin Cities Gateway
- 4.4 Approval of a Temporary On-Sale Liquor License for the Brown Boys Benefit (non-profit) at the Willow Tree Winery, 828 Constance Boulevard NE on July 19 and July 20, 2024
- 4.5 Approval of a Large Assembly License for the Ham Lake Chamber of Commerce at Lion's Park, 1220 157th Avenue NE, for the Freedom Festival on Saturday, June 29, 2024
- 4.6 Approval of an Off-Site Gambling Permit for the Ham Lake Chamber of Commerce to conduct bingo and pull-tabs on June 29, 2024 at Lion's Park, 1220 157th Avenue NE, for the Freedom Festival
- 4.7 Approval of a Field Party Permits for Maxx Bar & Grill, 17626 Central Avenue NE on May 17, 18 & 19, 2024 and September 27, 28 & 29, 2024
- 4.8 Approval of a Resolution for the application to the Minnesota Department of Natural Resources (DNR) for an Outdoor Recreation Grant Program for the proposed park upgrade in Hidden Forest East Park
- 4.9 Approval of a Resolution requesting the use of Anoka County Housing and Redevelopment Authority (HRA) funds to pay for the 2024 Voluntary Cost Sharing Agreement
- 4.10 Approval of a Resolution accepting a \$5,000 donation from the Ham Lake Fire Relief Association
- 4.11 Approval of a Resolution accepting the low bid for the replacement of County Ditch 58 cross-culvert underneath 152nd Avenue NE Project
- 4.12 Approval of Plans and Specifications and authorization to advertise for bids for the Meadow Park North of Constance Boulevard NE reconstruction project
- 4.13 Approval to award seal coating, striping/symbols and crack sealing to the low bidders, Allied Blacktop Company, Sir Lines-A-Lot, and Allied Blacktop Company
- 4.14 Approval of purchasing a used 2013 GMC 1-Ton Pick-up for the Fire Department
- 4.15 Road Committee Recommendations:
 - 1. Approval of the Expansion of the 2024 bituminous overlay project to include Idlewood 1st Addition, Idlewood 3rd Addition, 175th Lane NE West of Swedish Drive NE, Wisen's 11th Addition, Westlund's Creekside and a portion of McKay Drive NE
 - 2. Approval to Authorize the City Engineer to prepare the fiscal year 2026 LPP grant application for construction of the 162nd Lane NE and Buchanan Street NE backage road
 - 3. Approval of the proposed 901 Bunker Lake Boulevard NE cul-de-sac
 - 4. Approval of the MSA designation of Aberdeen Street NE and 165th Avenue and adoption of a Resolution

8.0	CITY ATTORNEY
7.1	Angela Brumbaugh – Discussion of Conduit Bonding request
7.0	APPEARANCES
6.0	ECONOMIC DEVELOPMENT AUTHORITY – None
5.0	PLANNING COMMISSION RECOMMENDATIONS – None

- 9.0 **CITY ENGINEER** 10.0 **CITY ADMINISTRATOR**
- 11.0 **COUNCIL BUSINESS** 11.1
- Committee Reports
 Announcements and future agenda items 11.2



15544 Central Avenue NE Ham Lake, Minnesota 55304 (763) 434-9555 info@ci.ham-lake.mn.us

CITY OF HAM LAKE CITY COUNCIL AND ECONOMIC DEVELOPMENT AUTHORITY MINUTES MONDAY, MARCH 18, 2024

The Ham Lake City Council and Economic Development Authority met for its regular meeting on Monday, March 18, 2024 at 6:00 p.m. in the Council Chambers at the Ham Lake City Hall located at 15544 Central Avenue NE in Ham Lake, Minnesota.

MEMBERS PRESENT:

Mayor Brian Kirkham and Councilmembers Gary Kirkeide, Jim Doyle,

Jesse Wilken and Al Parranto

MEMBERS ABSENT:

None

OTHERS PRESENT:

City Attorney, Mark Berglund; City Engineer, Dave Krugler; and Deputy

City Clerk, Dawnette Shimek

1.0 CALL TO ORDER - 6:00 P.M. – Pledge of Allegiance

Mayor Kirkham called the meeting to order and the Pledge of Allegiance was recited by all in attendance.

- **2.0** PUBLIC COMMENT None
- 3.0 SPECIAL APPEARANCES/PUBLIC HEARINGS
- 3.1 Lt. Anthony Mendoza, Anoka County Sheriff's Office Monthly Report
- Lt. Mendoza gave a summary of the Sheriff's Report for the month of February 2024.
- 3.2 <u>6:01 P.M. Public Hearing to consider the vacation of a portion of the right-or-way and drainage and utility easements on Lot 11, Block 2 and Lot 9, Block 3, Hidden Forest East and adoption of Resolution No. 24-10</u>

Mayor Kirkham opened the public hearing for comment at 6:05 p.m. and with there being no comment, Mayor Kirkham closed the public hearing at 6:05 p.m.

Motion by Kirkham, seconded by Parranto, to adopt Resolution No. 24-10 approving the vacation of a portion of the right-of-way and drainage and utility easements on Lot 11, Block 2 and Lot 9, Block 3, Hidden Forest East. All in favor, motion carried.

4.0 CONSENT AGENDA

These items are considered to be routine and will be enacted in one motion. There will be no separate discussion of these items unless a Councilmember or citizen so requests, in which event the item will be removed from the Consent Agenda and considered in normal sequence. (All items listed on the Consent Agenda are recommended for approval.)

- 4.1 Approval of minutes of March 4, 2024 and Workshop Minutes of March 4, 2024
- 4.2 Approval of claims in the amount of \$706,906.89
- 4.3 Approval of a Resolution supporting the Minnesota Associate of Community Telecommunications Administrators (MACTA)

Motion by Kirkham, seconded by Parranto, to approve the consent agenda with the omission of item 4.3. All in favor, motion carried.

Motion by Kirkeide, Seconded by Parranto, to table item 4.3 approving of a Resolution supporting the Minnesota Associate of Community Telecommunications Administrators (MACTA). All in favor, motion carried.

- 5.0 PLANNING COMMISSION RECOMMENDATIONS None
- **6.0 ECONOMIC DEVELOPMENT AUTHORITY** None
- 7.0 **APPEARANCES** None

AND THE RESERVE OF THE PARK OF THE

8.0 CITY ATTORNEY

Attorney Berglund stated that complaints have been drafted regarding violations at Live Wire Electrical Services, LLC and Goodfellas Motors Inc. located at 13319 Aberdeen Street NE. Councilmember Kirkeide asked Attorney Berglund if Councilmembers or staff are contacted by Live Wire Electrical Services, LLC or Goodfellas Motors Inc. should inquiries be referred to the Attorney's Office. Attorney Berglund stated all inquires should be referred his office.

- 9.0 **CITY ENGINEER** None
- 10.0 CITY ADMINISTRATOR None
- 11.0 COUNCIL BUSINESS
- 11.1 <u>Committee Reports</u>

Councilman Doyle stated that a Road Committee meeting was held prior to the City Council meeting and it went well. The street overlay project for 2024 came in under budget and five additional projects can be added for this year and still keep the costs under the Engineer's projected costs. Councilmember Kirkeide stated that just 1-1/2 years ago, there was a \$3 million deficit and in 2028 the City will be in the black of \$700,000.00.

11.2 Announcements and future agenda items – None

Motion by Kirkeide, seconded by Parranto, to adjourn the meeting at 6:11 p.m. All in favor, motion carried.

Dawnette Shimek, Deputy City Clerk

CITY OF HAM LAKE CLAIMS SUBMITTED TO COUNCIL April 1, 2024

CITY OF HAM LAKE

EFTS, CHECKS, AND BA	NK DRAFTS	03/19/24 - 04/01/24		
EFT	# 2022 - 2032		\$	7,543.58
REFUND CHECKS	#		Ф	1.40.000.40
CHECKS BANK DRAFTS	# 65935 - 65966 DFT0002688 -DFT	70002695	\$ \$	149,020.48 33,586.43
TOTAL EFTS, CHECKS,	AND BANK DRAFT	8		190,150.49
PAYROLL CHECKS				
03/22/24	Direct Deposits		\$	56,928.21
TOTAL PAYROLL CHEC	CKS		\$	56,928.21
VOID CHECKS				
CHECKS		•	\$	-
ZERO EFT			\$	-
BANK DRAFTS			\$	-
TOTAL VOIDS			\$	_
TOTAL OF ALL PAYME	NTS			247,078.70
APPROVED BY THE HAM	I LAKE CITY COUN	CIL THIS 1ST DAY OF APRIL 2	2024	
MAYOR			_	
		•		
COUNCILMEMBER			_	
	•	•		
COUNCILMEMBER				
			_	
			_	·
			_	
			_	·
COUNCILMEMBER			_	
COUNCILMEMBER			_	
COUNCILMEMBER				
COUNCILMEMBER			_	
COUNCILMEMBER			_	



City of Ham Lake, MN

Council Approval List

By (None)

Payment Dates 3/19/2024 - 4/1/2024

				, ,	
Payment Number	Vendor Name	Description (Item)	Account Name	Account Number	Amount
2022	ARAMARK UNIFORM & CAREE	PW UNIFORMS	Clothing & personal protectiv	100-43101-2210	92.94
2022	ARAMARK UNIFORM & CAREE	FIRST AID CABINET	Safety supplies	100-43101-2240	14.99
2022	ARAMARK UNIFORM & CAREE	PARK UNIFORMS	Clothing & personal protectiv	100-44101-2210	58.45
2022	ARAMARK UNIFORM & CAREE	PW UNIFORMS	Clothing & personal protectiv	100-43101-2210	96.89
2022	ARAMARK UNIFORM & CAREE	FIRST AID CABINET	Safety supplies	100-43101-2240	14.99
2022	ARAMARK UNIFORM & CAREE	PARK UNIFORMS	Clothing & personal protectiv	100-44101-2210	58.45
2023	BLAINE BROTHERS INC	#78 STEER AXLE ALIGNMENT	Vehicle repair & maintenance	100-43101-3470	367.41
2024	BRODIN PRESS	APRIL HAM LAKER	Editing	211-41704-3125	900.00
2025	CMT JANITORIAL SERVICES	SHERIFF'S OFFICE CLEANING	Cleaning service	100-41702-3430	153.00
2025	CMT JANITORIAL SERVICES	CITY HALL CLEANING	Cleaning service	100-41702-3430	612.00
2025	CMT JANITORIAL SERVICES	FIRE #1 CLEANING	Cleaning service	100-42202-3430	161.00
2025	CMT JANITORIAL SERVICES	FIRE #2 CLEANING	Cleaning service	100-42202-3430	151.00
2025	CMT JANITORIAL SERVICES	PW CLEANING	Cleaning service	100-43104-3430	148.00
2025	CMT JANITORIAL SERVICES	SR CENTER CLEANING	Cleaning service	100-44202-3430	300.00
2026	* *	APR COBRA - DK	COBRA receivable	100-11502	51.04
2026	DELTA DENTAL PLAN OF MINN		Dental Insurance	100-21711	810.03
2027	KILLMER ELECTRIC CO INC	SIGNAL REPAIR BUNKER & RA	Equipment repair & maintena	100-43401-3440	1,222.57
2028		#78 DRAG LINK, BALL JOINTS	Vehicle parts & supplies	100-43101-2340	418.49
2028	O'REILLY AUTOMOTIVE STORE	#78 HOSE, MEGACRIMPS	Vehicle parts & supplies	100-43101-2340	112.42
2028	O'REILLY AUTOMOTIVE STORE	#94 FLASHER	Equipment parts & supplies	100-43101-2320	23.74
2028		#47 SPRAY PAINT	Equipment parts & supplies	100-43101-2320	11.49
2029	QUADIENT LEASING USA INC	POSTAGE METER LEASE	Equipment rentals	100-45101-2320	308.04
2029	QUADIENT LEASING USA INC	POSTAGE METER LEASE	• •		154.02
2029	•		Equipment rentals	100-41701-3320	462.06
	QUADIENT LEASING USA INC	FEB - APR POSTAGE METER LE	Equipment rentals	100-41701-3320	59.56
2030	UNLIMITED SUPPLIES INC	LOCK NUTS, WASHERS, BOLTS	Operating supplies	100-43101-2290	690.00
2031	WICK COMMUNICATIONS-LEA		Printing	211-41704-3970	
2032	WRUCK SEWER & PORTABLE	FEB HAM LAKE BOAT LANDIN	Rentals-other	100-44101-3390	45.50
2032	WRUCK SEWER & PORTABLE	FEB LION'S PLAYGROUND REN	Rentals-other	100-44101-3390	45.50
65935	A.R. WELDING	C CHANNEL 4 PRESS	Equipment repair & maintena	100-43101-3440	5.00
65935	A.R. WELDING	FIRE HOUSE LIFT (PIPE)	Equipment repair & maintena	100-43101-3440	25.00
65935	A.R. WELDING	#59 BKT	Equipment repair & maintena	100-43101-3440	25.00
65935	A.R. WELDING	#59 4 PCS STEEL	Equipment repair & maintena	100-43101-3440	60.00
65935	A.R. WELDING	FIRE DEPT	Equipment repair & maintena	100-43101-3440	150.00
65935	A.R. WELDING	#54 WELD BKT	Equipment repair & maintena	100-43101-3440	350.00
65935	A.R. WELDING	SNOW PLOW 2X6 TUBE	Equipment repair & maintena	100-43101-3440	75.00
65935	A.R. WELDING	#70	Equipment repair & maintena	100-43101-3440	600.00
65935	A.R. WELDING	#75 ARM	Equipment repair & maintena	100-43101-3440	100.00
65936	ADAM'S PEST CONTROL, INC	PEST INSPECTION & TREATME	Building repair & maintenanc	100-41702-3420	219.00
65937	ANOKA COUNTY FIRE PROTEC	AUDIT FEE ALLOCATION	Other communication	100-42201-3290	351.00
65937	ANOKA COUNTY FIRE PROTEC	SPECIAL RESCUE TEAM ALLOC	Other communication	100-42201-3290	418.00
65937	ANOKA COUNTY FIRE PROTEC	RMS FIXED COST	Other communication	100-42201-3290	1,712.00
65937	ANOKA COUNTY FIRE PROTEC	RMS COST ALLOCATION	Other communication	100-42201-3290	4,729.00
65937	ANOKA COUNTY FIRE PROTEC	PSDS ALLOCATION	Other communication	100-42201-3290	8,027.00
65938	ANOKA COUNTY PROPERTY	PW WASTE MANAGEMENT	Waste management & recycli	100-43104-3630	272.58
65938	ANOKA COUNTY PROPERTY	LION'S WASTE MANAGEMENT	Waste management & recycli	100-44102-3630	272.58
65939	ANOKA COUNTY PROPERTY	FIRE #2 WASTE MANAGEMEN	Waste management & recycli	100-42202-3630	155.54
65940	ANOKA COUNTY PROPERTY	CITY HALL WASTE MANAGEM	Waste management & recycli	100-41702-3630	181.72
65940	ANOKA COUNTY PROPERTY	FIRE #1 WASTE MANAGEMEN	Waste management & recycli	100-42202-3630	181.72
65940	ANOKA COUNTY PROPERTY	SR CENTER WASTE MANAGE	Waste management & recycli	100-44202-3630	181.72
65941	ANOKA COUNTY PROPERTY	HAM LAKE PARK WASTE MAN	Waste management & recycli	100-44102-3630	69.14
65942	ANOKA COUNTY PROPERTY	HAM LAKE BOAT LAUNCH	Waste management & recycli	100-44102-3630	53.24
65943	ANOKA COUNTY TREASURY D	MAR BROADBAND	Internet & website	100-41301-3220	37.50
65943	ANOKA COUNTY TREASURY D	MAR BROADBAND FIRE #2	Internet & website	100-41301-3220	75.00
65944	ASPEN MILLS INC	UNIFORM - PM	Clothing & personal protectiv	100-42201-2210	185.30

Court in Approver Con-				rayment bates, sy 15, 2024	4/1/2024
Payment Number	Vend or Name	Description (Item)	Account Name	Account Number	Amount
65945	BLAINE LOCK & SAFE, INC.	KEYS	Operating supplies	100-43101-2290	36.00
65946	COMCAST BUSINESS	FIRE #1 ADD'L CABLE BOX	Rentals-other	100-42201-3390	11.33
65947	CORPORATE 4 INS AGENCY	AGENCY RENEWAL FEE CMC 1	Other professional services	100-41701-3190	2,350.00
65948	DEARBORN LIFE INS CO	APRIL VOL LIFE	Life Insurance	100-21714	171.60
65948	DEARBORN LIFE INS CO	APRIL LIFE	Life Insurance	100-21714	54.40
65949	DEHN OIL CO	240 GAL GASOLINE	Fuel	100-43101-2230	680.23
65949	DEHN OIL CO	244 GAL DIESEL	Fuel	100-43101-2230	709.02
65950	DELL MARKETING L.P.	FIRE #1 OPTIPLEX 7010 COMP	Controllable assets	100-42201-5120	1,036.00
65951	EBERT COMPANIES	FIRE #3	Capital assets	420-42201-5110	27,592.27
65952	FIRE INSTRUCTION & RESCUE	AIR MONITORING - 4 GAS MO	Training/conferences/schools	100-42201-3510	650.00
65952	FIRE INSTRUCTION & RESCUE	INSTRUCTOR I CLASS - CS, PD,	Training/conferences/schools	100-42201-3510	1,800.00
65952	FIRE INSTRUCTION & RESCUE	INCIDENT COMMAND - PRE-I	Training/conferences/schools	100-42201-3510	650.00
65953	FIRE SAFETY USA INC	CLASS A FOAM	Operating supplies	100-42201-2290	659.70
65954	FLEETPRIDE	FILTERS	Operating supplies	100-43101-2290	-209.12
65954	FLEETPRIDE	#93 TURBOCHARGER CORE	Vehicle parts & supplies	100-43101-2340	894.00
65954	FLEETPRIDE '	#93 TURBOCHARGER	Vehicle parts & supplies	100-43101-2340	1,498.57
65954	FLEETPRIDE	#93 TURBOCHARGER CORE	Vehicle parts & supplies	100-43101-2340	-894.00
65955	HEALTH PARTNERS INC	MARCH EAP	Other professional services	100-41701-3190	25.50
65956	MACQUEEN EQUIPMENT/MA	#68 RESISTOR	Equipment parts & supplies	100-43101-2320	52.41
65957	MENARDS-BLAINE	BLEACHER SUPPLIES (PINGER'	Controllable assets	440-44103-5120	69.06
65957	MENARDS-BLAINE	SURGE PROTECTOR, RAGS	Operating supplies	100-43101-2290	31.64
65958	MN/WI PLAYGROUND INC	LION'S PARK SHADE REPLACE	Capital assets	440-44103-5110	5,816.66
65958	MN/WI PLAYGROUND INC	HAM LAKE PARK SHADE REPL	Capital assets	440-44103-5110	11,633.34
65959	SUMMIT COMPANIES	FIRE EXTINGUISHER	Operating supplies	100-42201-2290	100.00
65960	TASC	MAY COBRA ADMINISTRATIO	Other professional services	100-41701-3190	26.74
65961	TJB HOMES INC	CANCEL PERMIT #2024-00041	Surcharge	100-22801	147.69
65961	TJB HOMES INC	CANCEL PERMIT #2024-00041	Building permits	100-32201	2,229.50
65961	TJB HOMES INC	CANCEL PERMIT #2024-00041	Plan checks	100-32210	1,449.18
65962	US BANK CORPORATE PAYME	ZOOM-Zoom March-DW	Dues & subscriptions	100-41201-3920	13.83
65962	US BANK CORPORATE PAYME	AMAZON-gaff tape-NW	Office supplies	100-41302-2110	68.80
65962	US BANK CORPORATE PAYME	AMAZON-label maker tape-N	Office supplies	100-41701-2110	25.36
65962	US BANK CORPORATE PAYME	AMAZON-rust stain remover-	Operating supplies	100-41701-2290	83.80
65962	US BANK CORPORATE PAYME	IOS-tp, trash bags, paper tow	Operating supplies	100-41701-2290	198.45
65962	US BANK CORPORATE PAYME	AMAZON-coffee, creamer-NW	Operating supplies	100-41701-2290	57.90
65962	US BANK CORPORATE PAYME	PANTHEON-website-NW	Software licenses & upgrades	100-41701-2510	300.00
65962	US BANK CORPORATE PAYME	AMAZON-grinder, impact wre	Covid 19	100-41701-4153	396.03
65962	US BANK CORPORATE PAYME	USPS-Send equipment for ser	Postage	100-42201-2120	12.30
65962	US BANK CORPORATE PAYME	PROPPER-Wildland Gear-MR	Clothing & personal protectiv	100-42201-2210	7,775.81
65962	US BANK CORPORATE PAYME	PROPPER-Wildland Gear-MR	Clothing & personal protectiv	100-42201-2210	1,784.91
65962	US BANK CORPORATE PAYME	HOLIDAY-Nonoxy gas-MR	Fuel	100-42201-2230	18.32
65962	US BANK CORPORATE PAYME	TRAFFIC SAFETY-Portable Safe	Operating supplies	100-42201-2290	310.80
65962	US BANK CORPORATE PAYME	AMAZON-trauma bags, AA ba	Operating supplies	100-42201-2290	268.38
65962	US BANK CORPORATE PAYME	AMAZON-oxygen masks, airw	Operating supplies	100-42201-2290	246.92
65962	US BANK CORPORATE PAYME	AMAZON-oxygen wrench, sur	Operating supplies	100-42201-2290	59.13
65962	US BANK CORPORATE PAYME	AMAZON-exam gloves-NW	Operating supplies	100-42201-2290	39.89
65962	US BANK CORPORATE PAYME	AMAZON-first aid supplies-N	Operating supplies	100-42201-2290	340.95
65962	US BANK CORPORATE PAYME	AMAZON-bandage shears-N	Operating supplies	100-42201-2290	35.85
65962	US BANK CORPORATE PAYME	IOS-toilet paper-NW	Operating supplies	100-42201-2290	27.58
65962	US BANK CORPORATE PAYME	AMAZON-pulse oximeters-N	Operating supplies	100-42201-2290	38.64
65962	US BANK CORPORATE PAYME	TOP A TRUCK-R3 Brush Guard	Vehicle parts & supplies	100-42201-2340	839.00
65962	US BANK CORPORATE PAYME	AMAZON-fire pump bags-NW	Small tools	100-42201-2410	1,199.94
65962	US BANK CORPORATE PAYME	LOWES-Small tools-MR	Small tools	100-42201-2410	499.56
65962	US BANK CORPORATE PAYME	MN IAAI-Conference for Lew-	Training/conferences/schools	100-42201-3510	275.00
65962	US BANK CORPORATE PAYME	MSFCA-2024 Membership-M	Dues & subscriptions	100-42201-3920	340.00
65962	US BANK CORPORATE PAYME	NVFC-2024 Membership-MR	Dues & subscriptions	100-42201-3920	21.00
65962	US BANK CORPORATE PAYME	AMAZON-#94 drain valve-NW	Equipment parts & supplies	100-43101-2320	14.84
65962	US BANK CORPORATE PAYME	AMAZON-#78 ball joints-NW	Vehicle parts & supplies	100-43101-2320	65.99
65962	US BANK CORPORATE PAYME	AMAZON-battery adapter-NW	Small tools	100-43101-2410	16.81
65962	US BANK CORPORATE PAYME	AAA IND'L SUPPLY-Gate Lock-J	Building repair & maintenanc	100-43104-2310	295.02
65962	US BANK CORPORATE PAYME	GOKEYLESS-Gate Lock-JW	Building repair & maintenanc	100-43104-2310	52.95
	TE STATE OF THE FIRST	January Sale Look III	and repair of manifemant	100 TOTOT 2010	32,33

Payment Dates: 3/19/2024 - 4/1/2024

Payment Number.	Vendor Name	Description (Item)	Account Name	Account Number	Amount
65962	US BANK CORPORATE PAYME	CENTRAL TRAILER-#107 Gate	Equipment parts & supplies	100-44101-2320	45.84
65962	US BANK CORPORATE PAYME	DNR-HL PARK IRRIGATION PER	Dues & subscriptions	100-44101-3920	400.00
65965	WARNING LITES OF MN INC	STREET MARKINGS	Blacktop maintenance	100-43101-3410	35,620.74
65966	Z SYSTEMS ·	FIRE #3 VIDEO EQUIPMENT	Capital assets	210-41705-5110	19,446.38
DFT0002688	COMPENSATION CONSULTAN	Health Savings Account	HSA Account	100-21712	150.00
DFT0002689	EMPOWER	Deferred Compensation	Deferred compensation	100-21704	2,210.00
DFT0002689	EMPOWER	Roth IRA	Deferred compensation	100-21704	200.00
DFT0002690	EMPOWER-HCSP	PTO Pay Out	Other payroll deductions	100-21706	1,606.80
DFT0002691	IRS-Payroll Tax	Federal Withholding	Federal WH/FICA/MC	100-21701	6,469.38
DFT0002691	IRS-Payroll Tax	Medicare Payable	Federal WH/FICA/MC	100-21701	2,035.80
DFT0002691	IRS-Payroll Tax	Social Security Payable	Federal WH/FICA/MC	100-21701	8,065.38
DFT0002692	MN STATE DEPT OF REVENUE-	MN State Withholding	State W/H	100-21702	2,798.34
DFT0002693	PERA	Retirement-Coordinated	PERA	100-21703	7,341.70
DFT0002693	PERA	Retirement-Elected Officials	PERA	100-21703	81.68
DFT0002693	PERA	Retirement-Police & Fire	PERA	100-21703	1,280.53
DFT0002694	US POSTMASTER	SR CENTER POSTAGE	Postage Liability	100-20204	42.30
DFT0002695	US POSTMASTER	HAM LAKER POSTAGE	Postage	211-41704-2120	1,304.52
				Grand Total:	190,150.49

Report Summary

Fund Summary

Fund		Payment Amount
100 - GENERAL		122,698.26
210 - CABLE TV		19,446.38
211 - HAM LAKER		2,894.52
420 - FIRE EQUIPMENT		27,592.27
440 - PARK & BEACH LAND		17,519.06
• •	Grand Total:	190,150,49

Account Summary

•	Account Summary	
Account Number	Account Name	Payment Amount
100-11502	COBRA receivable	51.04
100-20204	Postage Liability	42.30
100-21701	Federal WH/FICA/MC	16,570.56
100-21702	State W/H	2,798.34
100-21703	PERA	8,703.91
100-21704	Deferred compensation	2,410.00
100-21706	Other payroll deductions	1,606.80
100-21711	Dental Insurance	810.03
100-21712	HSA Account	150.00
100-21714	Life Insurance	226.00
100-22801	Surcharge	147.69
100-32201	Building permits	2,229.50
100-32210	Plan checks	1,449.18
100-41201-3920	Dues & subscriptions	13.83
100-41301-3220	Internet & website	112.50
100-41302-2110	Office supplies	68.80
100-41701-2110	Office supplies	25.36
100-41701-2290	Operating supplies	340.15
100-41701-2510	Software licenses & upgr	300.00
100-41701-3190	Other professional servi	2,402.24
100-41701-3320	Equipment rentals	924.12
100-41701-4153	Covid 19	396.03
100-41702-3420	Building repair & mainte	219.00
100-41702-3430	Cleaning service	765.00
100-41702-3630	Waste management & r	181.72
100-42201-2120	Postage	12.30
100-422 01-2210	Clothing & personal prot	9,746.02
100-422 01-2230	Fuel	18.32
100-422 01-2290	Operating supplies	2,127.84
100-422 01-2340	Vehicle parts & supplies	839.00
100-422 01-2410	Small tools	1,699.50
100-422 01-3290	Other communication	15,237.00
100-422 01-3390	Rentals-other	11.33
100-422 01-3510	Training/conferences/sc	3,375.00
100-422 01-3920	Dues & subscriptions	361.00
100-422 01-5120	Controllable assets	1,036.00
100-422 02-3430	Cleaning service	312.00
100-422 02-3630	Waste management & r	337.26
100-43101-2210	Clothing & personal prot	189.83
100-43 101-2230	Fuel	1,389.25
100-43 101-2240	Safety supplies	29.98
100-43 101-2290	Operating supplies	-81.92
. 100-43 101-2320	Equipment parts & suppl	102.48
100-43 101-2340	Vehicle parts & supplies	2,095.47
100-43101-2410	Small tools	16.81
100-431 01-3410	Blacktop maintenance	35,620.74
100-431 01-3440	Equipment repair & mai	1,390.00
100-431 01-3470	Vehicle repair & mainten	367.41

Account Summary

	,	
Account Number	Account Name	Payment Amount
100-431 04-2310	Building repair & mainte	347.97
100-431 04-3430	Cleaning service	148.00
100 ₁ 43 104-3630	Waste management & r	272.58
100-434 01-3440	Equipment repair & mai	1,222.57
100-44101-2210	Clothing & personal prot	116.90
100-441 01-2320	Equipment parts & suppl	45.84
100-441 01-3390	Rentals-other	91.00
100-441 01-3920	Dues & subscriptions	400.00
100-44102-3630	Waste management & r	394.96
100-442 02-3430	Cleaning service	300.00
10/1-442 02-3630	Waste management & r	181.72
210 41705-5110	Capital assets	19,446.38
211-41704-2120	Postage	1,304.52
211-41704-3125	Editing	900.00
211-11704-3970	Printing	690.00
420 422 01-5110	Capital assets	27,592.27
447-44103-5110	Capital assets	17,450.00
44 / 44103-5120	Controllable assets	69.06
	Grand Total:	190,150.49

Project Account Summary

Project Account Key		Payment Amount
*** h ne**		190,150.49
	Grand Total:	190,150,49



City of Ham Lake, MN

EFT Payroll Check Register

Report Summary
Pay Period: 3/3/2024-3/16/2024

Packet: PYPKT01601 - PPE 03/16/24 PAID 03/22/24

Payroll Set: City of Ham Lake - 01

Туре	Count	Amount
Regular Checks	0	0.00
Manual Checks	0	0.00
Reversals	0	0.00
Voided Checks	0	0.00
Direct Deposits	113	56,928.21
Total	113	56,928.21

Meeting Date: April 1, 2024

CITY OF HAM LAKE

STAFF REPORT

To:

Mayor and Councilmembers

From:

Denise Webster, City Administrator

Subject:

Twin Cities Gateway Grant Agreement

Introduction/Discussion: Twin Cities Gateway (TCG) has informed us that Ham Lake is eligible to receive \$8,100 for marketing and promotional expenses to increase participation or enhance an event happening within the City.

The necessary invoices for the expenditures and the reimbursement requests will be added to a future Council's bill list for approval once the grant is received.

Recommendation: I recommend approval of the 2024 Member City Grant Agreement with Twin Cities Gateway.



Ham Lake 2024 Member City Grant Agreement

This Agreement between the City of Ham Lake, 15544 Central Avenue NE, Ham Lake, MN 55304 there in after the "City," and Twin Cities Gateway, a Minnesota non-profit corporation, 7071 University Ave NE Fridley, MN 55432, hereinafter the "Bureau," contains the terms and conditions for a grant to the City in the amount of \$8,100 from the Bureau to the City.

Whereas the grant funding provided is based on local option lodging taxes collected by the City and the nine other member cities of the Bureau and

Whereas the City agrees to expend the grant funding in compliance with MN Statute 469.10 which states that gross proceeds from any tax imposed shall be used for the purpose of marketing and promoting the City as a tourist or convention center and

Whereas the Bureau has specified that grant funds must be used for advertising, marketing, and promotional efforts to increase participation, attendance, or visitation to an event, activity, or facility located within the City, and / or to add new activities to enhance existing events, and

Whereas the Bureau specifies that advertising, marketing, and promotional efforts for which said grant funding is used must extend beyond the borders, or boundaries of the City and

Whereas it is agreed that prior to December 31, 2024, the City of Ham Lake will provide an overview of how the Bureau grant funding was used, as well as provide documentation of expenses via copies of actual receipts or invoices in accordance with this Agreement and

Now by execution of this Agreement, the City and the Bureau agree to and approve the terms.

By:	City of Ham Lake	By: Al Stauffacher/ Twin Cities Gateway
VIII CONTRACTOR OF THE CONTRAC		
Sig	nature	Signature
Date:		Date:

Meeting Date: April 1, 2024



To:

Mayor and Councilmembers

From:

Dawnette Shimek, Deputy City Clerk

Item/Title/Subject: Temporary One-Day (up to 4 days) Liquor License

Introduction/Discussion: Attached is an application from the Brown Boys Benefit requesting a Temporary One-Day (up to 4 days) Liquor License at Willow Tree Vineyard at 828 Constance Boulevard NE for Friday, July 19, 2024 and Saturday, July 20, 2024.

Recommendation: I recommend approval of the Temporary One-Day (up to 4 days) Liquor License for the Brown Boys Benefit for Friday, July 19, 2024 and Saturday, July 20, 2024.



Minnesota Department of Public Safety Alcohol and Gambling Enforcement Division 445 Minnesota Street, Suite 1600, St. Paul, MN 55101 651-201-7507 TTY 651-282-6555

APPLICATION AND PERMIT FOR A 1 DAY TO 4 DAY TEMPORARY ON-SALE LIQUOR LICENSE

Name of organization	Date of organ	nization	Tax exempt number
Brown BOYS Benefit	3/1/19		81-5087973
Organization Address (No PO Boxes)	City	State	Zip Code
13216 Urbank Ct NE	Blaine	MN	55449
Name of person making application	Business pho	ne	Home phone
Andrew Brown	612-812	-9947	
Date(s) of event	Type of organization	Microdistille	ry 🔲 Small Brewer
7/19/24 + 7/20/24	Club Charitable	Religious	s 🔲 Other non-profit
Organization officer's name	City	State	Zip Code
Andrew Brown	Blaine	MN	55149
Organization officer's name	City	State	Zip Code
Jany Brown	Blance	MN	55449
Organization officer's name	City	State	Zip Code
Cuitlin Fisher	Coon layida	MN	55/18
Location where permit will be used. If an outdoor area, describe. Willow TRU Winzy - Field in Front	•		De la companya della companya della companya de la companya della
828 Constance Blud NE Ham Lake, MN 6	6304		
If the applicant will contract for intoxicating liquor service give the Liquid Motion, LLC LDT 22 Market	name and address of the lie		
If the applicant will carry liquor liability insurance please provide the			
MNSTARINSURANCE/ATLAS IN		POKER	3 1,0 <i>00,0</i> 00
APPLICATION MUST BE APPROVED BY CITY OR COUNTY BEFO	ROVAL DRE SUBMITTING TO ALCOHOL AT	·	/ /
Ham/alla			
City or County approving the license		Date Appr	
Fee Amount		Permit D	ate
Event in conjunction with a community festival Yes No Current population of city	City	or County E-r	mail Address
Please Print Name of City Clerk or County Official CLERKS NOTICE: Submit this form to Alcohol and C	Signature City Clerk or Sambling Enforcemen	•	

No Temp Applications faxed or mailed. Only emailed.

ONE SUBMISSION PER EMAIL, APPLICATION ONLY.

PLEASE PROVIDE A VALID E-MAIL ADDRESS FOR THE CITY/COUNTY AS ALL TEMPORARY PERMIT APPROVALS WILL BE SENT BACK VIA EMAIL. E-MAIL THE APPLICATION SIGNED BY CITY/COUNTY TO AGE.TEMPORARYAPPLICATION@STATE.MN.US

<u>CITY OF HAM LAKE</u> TENNESSEN WARNING

In connection with your request for a license the City of Ham Lake has asked that you provide information about yourself which is classified as either *private* or *confidential* by the Minnesota Government Data Practices Act (M.S.A. 13.04). Accordingly, the City is required to inform you of the following:

- 1. The private or confidential information requested includes, but may not necessarily be limited to, the following: Your social security number or Minnesota business identification number.
- 2. The purpose and intended use of the information requested is: To comply with Minnesota Statutes, Section 270.72.
- 3. You are required to supply the requested information.
- 4. The known consequences of supplying the requested information are as follows: Loss or denial of the requested license if you owe the State of Minnesota delinquent taxes, penalties or interest.
- 5. The known consequences of refusing to supply the requested information is: Your request for a license cannot be processed.
- 6. The following persons and entities are authorized by law to receive the information if provided: State of Minnesota Department of Revenue and other government agencies as provided by law.

The undersigned, by signing this notice, acknowledges that he/she has read and understood the contents of this notice.

Data

signature of Applicant

Print Name



15544 Central Avenue NE Ham Lake, Minnesota 55304 (763) 434-9555 info@ci.ham-lake.mn.us Receipt # 99/35 Fee \$100.00

CITY OF HAM LAKE LARGE ASSEMBLY LICENSE APPLICATION

Name of Organization Ham Lake A	rea Chamber of Commerce
Contact Person (1) Kari Lund	Phone 612-209-0539
Contact Person (2)	Phone
Contact Person (3)	Phone
Applicant's Address 15544 Centra	Ave NE, Ham Lake, MN 55304
Name & Address of Person(s) response	ole for payment of bills: same as above
I, Kari Lund hereby mal	e application of behalf of Ham Lake Area Chamber of Commerce
	Society, Group of Association Other
with the name, date of birth, residence, stock or membership of said corporatio	certified copy of the Articles of Incorporation/Organization together and mailing address of each person holding 10 percent or more of the or LLC) o permit the lawful assembly of over 200 persons on the following
Ham Lake Lions Park at 1220	157th Ave NE, Ham Lake 55304
The nature and purpose of the assembl	will be as follows: Freedom Festival
The assembly will be held on the 29th	day of June, 2024_ between the hours of
1:00pm AM/PM and 11:00pm AM/PM.	
The maximum number of persons I wi	permit to attend are 5000 persons. The maximum
number of event tickets to be sold, if a	plicable are

	JTDOOR MUSIC – Will there be outdoor music? ✓ Yes ✓ No
If y	yes, please describe: Christopher Daniel Hanson Band
Ou	atdoor music: Start Time 7:00pm AM/PM End Time 10:00pm AM/PM
1.	MY PLANS FOR FENCING the location of the assembly and the gates contained in such fence
no	fencing except to block off earlier in the day where food trucks, ACSO and FD will be
2.	MY PLANS FOR SUPPLYING POTABLE WATER, including the source, amount available a location of outlets:
drii	nking fountain at concessions building, usable hose for potable water inside there for the food vendors
fo	od vendors also selling/giving away bottled water
3.	MY PLANS FOR PROVIDING TOILET AND LAVATORY FACILITIES including the source number, location, type and means of disposing of waste. Advise of number of portable restroom
	to be supplied on premises:
uti	to be supplied on premises: ilize existing restroom building plus have additional 12 port a potties for the event
uti	**
<u> </u>	ilize existing restroom building plus have additional 12 port a potties for the event
4. W	dize existing restroom building plus have additional 12 port a potties for the event MY PLANS FOR HOLDING, collecting and disposing of solid waste material:
4. W	MY PLANS FOR HOLDING, collecting and disposing of solid waste material: orking with public works to be sure we have enough dumpsters and waste
4. we re 5.	MY PLANS FOR HOLDING, collecting and disposing of solid waste material: orking with public works to be sure we have enough dumpsters and waste exceptacles positioned around the park MY PLANS TO PROVIDE FOR MEDICAL FACILITIES, including the location and the construction of a medical structure, the names, addresses and hours of availability of physicians
4. we re 5.	MY PLANS FOR HOLDING, collecting and disposing of solid waste material: orking with public works to be sure we have enough dumpsters and waste ceptacles positioned around the park MY PLANS TO PROVIDE FOR MEDICAL FACILITIES, including the location and the construction of a medical structure, the names, addresses and hours of availability of physicians and nurses, and provisions for emergency ambulance service:
4. we re 5.	MY PLANS FOR HOLDING, collecting and disposing of solid waste material: orking with public works to be sure we have enough dumpsters and waste expectacles positioned around the park MY PLANS TO PROVIDE FOR MEDICAL FACILITIES, including the location and the construction of a medical structure, the names, addresses and hours of availability of physicians and nurses, and provisions for emergency ambulance service: oth the ACSO and HL Fire Dept will be onsite. Event committee has cell

7. MY PLANS FOR PARKING VEHICLES, including size and location of lots, points of highway access and interior routes between highway access and parking lots:
existing parking lots, side streets and along one side of 157th as per previous years.
8. MY PLANS FOR TELEPHONE SERVICE, including the source, number and location of telephones:
cell phones on hand for all event committee located in the chamber tent
9. MY PLANS FOR SECURITY, including the number of guards, their employment, their names addresses, credentials and hours of availability:
Anoka County Sheriff's Office will be present
10. MY PLANS FOR FIRE PROTECTION:
HL Fire Dept will be present
11. MY PLANS FOR SOUND CONTROL AND SOUND AMPLIFICATION, if any, including number and location and power of amplifiers and speakers:
Band will be playing from pavillion. They have a specified sound technician
to contol volume as needed
12. MY PLANS FOR FOOD CONCESSIONS and concessionaires who will be allowed to operate the grounds, including the names and addresses of all concessionaires and their license or perminumbers:
Route 65, KCM Eggrolls, Ham Lake Lions Club, Blue House Corn Company
Taullele Concessions, White Rabbit Kitchen, The Parlor, Mansetti's, Now That's Waffles
13. MY PLANS FOR AREA TRAFFIC CONTROL for egress from and exit onto public roads and highway:
ACSO will be directing traffic after the fireworks are finished

14. MY PLANS FOR COMPLYING WITH THE INS	URANCE REQUIREMENT (Article 7-622 (F):
will be getting event specific insurance with	n City of Ham Lake listed as
additional insured - will provide a copy onc	ce I have it - See affached!
15. I HAVE ATTACHED A SITE PLAN DRAWN A shows the dimensioned locations of all activities, strucestrooms/toilets facilities, vendor booths, tents of features to be involved.)	ictures, parking and driveways, concession areas,
16. I ACKNOWLEDGE THAT I HAVE RECEIVED LAKE CITY CODE pertaining to Large Assembly	
I, Kari Lund being duly swo license to permit a large assembly in the City of Ham l	orn upon oath, hereby make application for a Lake, Minnesota.
Applicant knows the contents of this application and herein are true or his/her own knowledge, save as to s and as to those, he/she believes them to be true.	
APPLICANT:	3/25/2024
Signature	Date
OWNER OF RECORD of the above- described pr permission to hold an assembly of 200 or more person PROPERTY OWNER: (if different than applicant)	11 ,
Signature	Date

APPROVED WITH THESE CONTINGENCIES:

All food vendors must obtain Permit from And obtain License from the City of Ham Lake.	oka County, and Transient S	ales merchants must
Applicant must pay the Anoka County Sheriff	s Office for De	puties.
Applicant must provide portable	le restrooms.	
Applicants must install barricades and remove	barricades.	
Applicant is responsible for picking up litter fr	om the park immediately af	ter the event.
The hours of outdoor music are limited to	AM/PM to	AM/PM.
Other:		
APPROVAL OF THE LARGE ASSEMBLY PERMIT Approved by the Planning Commission	Ι	
Signature	Date	
Approved by the Anoka County Sheriff's Office		
Signature	Date	
Referred and Approved by		
City Administrator	Date	
Approved by the Ham Lake City Council on this	day of	, 2024 .

15544 Central Avenue NE Ham Lake, Minnesota 55304 (763) 434-9555 info@ci.ham-lake.mn.us

NOTICE TO ALL APPLICANTS FOR MUNICIPAL PERMITS, LICENSES, OR OTHER MUNICIPAL ACTION

- 1. If you are requesting municipal action on any request for any of the above, you will be required to furnish certain information about yourself, the project you are involved in, or other matters pertaining to the subject. Some of the information you are asked to provide is classified by state law as either private or confidential. Private data is information which generally cannot be given to the public but can be given to the subject of the data. Confidential data is information which generally cannot be given to either the public or the subject of the data.
- 2. The purpose of this information is to enable the City Staff, Commissions, Council or other government agencies to evaluate relevant factors in considering your request. You are not legally required to provide this information. If you do not provide the requested information, the City may not act upon your request.
- 3. The information you supply <u>will be public</u> and available to any entity requesting to inspect the information.

DATA PRACTICES ADVISORY TENNESSEN WARNING

REQUIRED BY MINNESOTA STATUTES CHAPTER 13.04

SIGNED BY:	100	
COMPANY/TITLE:	Han Lak	Charle of Comm
DATE:	3-24	-24



15544 Central Avenue NE Ham Lake, Minnesota 55304 (763) 434-9555 info@ci.ham-lake.mn.us

ACKNOWLEDGEMENT OF RESPONSIBILITY TO REIMBURSE EXPENSES

The undersigned,, having applied to the City of Ham Lake for consideration of a planning and zoning request, or any other permit, license, or action requiring review and/or approval of the City, as follows:
acknowledges that the sum of \$
The following statement must be signed if the applicant is not the property owner:
, as owner of the property involved in the foregoing application, agrees to be jointly and severally liable for payment of the foregoing fees.
Property Owner Signature Dated



CERTIFICATE OF LIABILITY INSURANCE


DATE (MM/DD/YYYY) 03/22/2024

THIS CERTIFICATE IS ISSUED AS A MATTER OF INFORMATION ONLY AND CONFERS NO RIGHTS UPON THE CERTIFICATE HOLDER. THIS CERTIFICATE DOES NOT AFFIRMATIVELY OR NEGATIVELY AMEND, EXTEND OR ALTER THE COVERAGE AFFORDED BY THE POLICIES BELOW. THIS CERTIFICATE OF INSURANCE DOES NOT CONSTITUTE A CONTRACT BETWEEN THE ISSUING INSURER(S), AUTHORIZED REPRESENTATIVE OR PRODUCER, AND THE CERTIFICATE HOLDER.

IMPORTANT: If the certificate holder is an ADDITIONAL INSURED, the policy(ies) must have ADDITIONAL INSURED provisions or be endorsed. If SUBROGATION IS WAIVED, subject to the terms and conditions of the policy, certain policies may require an endorsement. A statement on this certificate does not confer rights to the certificate holder in lieu of such endorsement(s).

tŀ	is certificate does not confer rights to	the c	ertifi		endor	sement(s).	,	an endorsement.		•
PRODUCER				CONTACT Select Service Team						
North Risk Partners				PHONE (A/C, No, Ext): (763) 244-3735 FAX (A/C, No): (763) 575-7301						
611 Walnut Street				E-MAIL ADDRESS: selectserviceteam@northriskpartners.com						
Suite 1			INSURER(S) AFFORDING COVERAGE NAIC #							
Monticello MN 55362			INSURER A: Gateway Specialty Insurance							
INSU	RED				INSURER B:					
	Ham Lake Chamber Of Commer	rce			INSURE	RC:				
	15444 Central Ave NE				INSURE					
					INSURE					
	Ham Lake			MN 55304	INSURE	RF:				
CO	/ERAGES CER	TIFIC	ATE I	NUMBER: Master			THE MANAGEMENT OF THE STATE OF	REVISION NUMBE	R:	
IN C E	IIS IS TO CERTIFY THAT THE POLICIES OF I DICATED. NOTWITHSTANDING ANY REQUIF ERTIFICATE MAY BE ISSUED OR MAY PERTA (CLUSIONS AND CONDITIONS OF SUCH PO	REME VIN, TH LICIES	NT, TE HE INS S. LIM	ERM OR CONDITION OF ANY (SURANCE AFFORDED BY THE	CONTRA E POLICI	ACT OR OTHER ES DESCRIBE ED BY PAID CI	R DOCUMENT V D.HEREIN IS SI LAIMS,	WITH RESPECT TO W	VHICH THIS	
INSR LTR	TYPE OF INSURANCE	ADDL INSD	SUBR WVD	POLICY NUMBER		POLICY EFF (MM/DD/YYYY)	POLICY EXP (MM/DD/YYYY)		LIMITS	
	COMMERCIAL GENERAL LIABILITY							EACH OCCURRENCE	\$ 1,0	000,000
	CLAIMS-MADE CCCUR							DAMAGE TO RENTED PREMISES (Ea occurren	nce) \$ 10	0,000
								MED EXP (Any one pers	son) \$ 5,0	
Α		Y		NBP1557613E		01/19/2024	01/19/2025	PERSONAL & ADV INJU		000,000
	GEN'L AGGREGATE LIMIT APPLIES PER:							GENERAL AGGREGATE	s 2,0	000,000
	PRO- JECT LOC							PRODUCTS - COMP/OF	1.0	000,000
	OTHER:								\$	
	AUTOMOBILE LIABILITY							COMBINED SINGLE LIN (Ea accident)	VIIT \$	
	ANY AUTO							BODILY INJURY (Per pe	erson) \$	
	OWNED SCHEDULED AUTOS ONLY AUTOS							BODILY INJURY (Per ac	cident) \$	
	HIRED NON-OWNED							PROPERTY DAMAGE (Per accident)	\$	
	AUTOS ONLY AUTOS ONLY							(Fei accident)	\$	
	UMBRELLA LIAB OCCUR							EACH OCCURRENCE	\$	
	EXCESS LIAB CLAIMS-MADE							AGGREGATE	\$	
	DED RETENTION \$							7100/1LO/11L	s	
-	WORKERS COMPENSATION					***************************************		PER STATUTE	OTH- ER	
	AND EMPLOYERS' LIABILITY ANY PROPRIETOR/PARTNER/EXECUTIVE							E.L. EACH ACCIDENT	\$	
	OFFICER/MEMBER EXCLUDED? (Mandatory in NH)	N/A						E.L. DISEASE - EA EMP		
	If yes, describe under DESCRIPTION OF OPERATIONS below							E.L. DISEASE - POLICY		***************************************
	BEOOM FION OF GIFEINMONE BOOM			:				L.L. BIOLINGE TOLIGI	Σ ψ	
Eve Date	RIPTION OF OPERATIONS / LOCATIONS / VEHICLE nt: Ham Lake Freedom Festival s: June 29, 2024 ation: Ham Lake Lions Park; 1220 157th Ave				may be at	ttached if more sp	pace is required)			
Cer	ificate holder is an additional insured in rega	ards to	Gene	eral Liability when required in	written	contract with th	ne insured ner	nolicy provisions		
OGI	mode noider is an additional insured in rega	45 (Cont	Sian and miles required in	.,,mon	oo.maot will t	io moureu, per	pency provisions.		
CE	RTIFICATE HOLDER				CANC	ELLATION				
	City of Ham Lake 15544 Central Ave NE				THE	EXPIRATION D	ATE THEREOF	SCRIBED POLICIES E , NOTICE WILL BE D PROVISIONS.		ED BEFORE
	, contractive in				AUTHORIZED REPRESENTATIVE					
	Ham Lake			MN 55304	Emilee of Juerson					

Freedom Festival Event Map - Detail



Freedom Festival Event Map - Entire Park Area



LG230 Application to Conduct Off-Site Gambling

No Fee

ORGANIZ	ATION INFORMATION		
Organization	Name: Ham lake chamber of	Commercuicense N	umber: 0794-8
	The state of the s	city: Humlake	
Chief Executi	ve Officer (CEO) Name: Tim Sofie	Daytime F	Phone: 7103-434-3011
Gambling Ma	nager Name: Carrie Folstrom	Daytime I	Phone: 612-396-9763
GAMBLIN	G ACTIVITY		
Fron	te events are allowed each calendar year not to exin 6/29/24 to 6/29/24 pe of games that will be conducted: Raffle Pull-Tabs Bingo	cceed a total of 36 days.	Paddlewheel
GAMBLIN	G PREMISES		
Do n If no Does your or	ss and ship): 1220 151 M . Houm not use a post office box. It is street address, write in road designations (exam ganization own the gambling premises? If yes, a lease is not required. If no, the lease agreement below must be compared.	ple: 3 miles east of Hwy. 63	on County Road 42).
LEASE AG	REEMENT FOR OFF-SITE ACTIVITY	a lease agreement i	s not required for raffles)
All obligation Any This	aid for the leased area: \$	ne lessor and lessee.	
Lessor's Sign	ature:		Date:
Print Lessor's	s Name:		
	CONTIN	IUE TO PAGE 2	

Acknowledgment by Local Unit of Gove	a contract the contract to the				
CITY APPROVAL for a gambling premises located within city limits	COUNTY APPROVAL for a gambling premises located in a township				
City Name:	County Name:				
Date Approved by City Council:	Date Approved by County Board:				
Resolution Number:	Resolution Number:				
(If none, attach meeting minutes.)	(If none, attach meeting minutes.)				
Signature of City Personnel:	Signature of County Personnel:				
Title: Date Signed:	Title: Date Signed:				
	TOWNSHIP NAME:				
Local unit of government must sign.	Complete below only if required by the county. On behalf of the township, I acknowledge that the organization is applying to conduct gambling activity within the township limits. (A township has no statutory authority to approve or deny an application, per Minnesota Statutes 349.213, Subd. 2.)				
	Print Township Name:				
	Signature of Township Officer:				
	Title: Date Signed:				
CHIEF EXECUTIVE OFFICER (CEO) ACKNOW					
If the CEO has changed and the current CEO has not filed Board, he or she must do so at this time. I have read this application, and all information is true, as stated in this application.	ation's CEO and have their name on file with the Gambling Control Board. a LG200B Organization Officers Affidavit with the Gambling Control ccurate, and complete and, if applicable, agree to the lease terms as 2-21-24				
Signature of CEO (must be CEO's signature; designee m	nay not sign) Date				
Mail or fax to:	No attachments required.				
Minnesota Gambling Control Board Suite 300 South 1711 West County Road B Roseville, MN 55113 Fax: 651-639-4032	Questions? Contact a Licensing Specialist at 651-539-1900,				
This publication will be made available in	alternative format (i.e. large print, braille) upon request.				
Data privacy notice: The information requested on this form (and attachments) will be used by the Gambling Control Board (Board) to					

determine your organization's qualifications to be involved in lawful gambling activities in Minnesota. Your organization has the right to refuse to supply the information; however, if your organization refuses to supply this information, the Board may not be able to determine your organization's qualifications and, as a consequence, may refuse to issue a permit. If your organization supplies the information requested, the Board will be able to process your organization's application.

Your organization's name and address will be public information when received by the Board. All other information provided will be private data about your organization until the Board issues the permit. When the Board issues the permit, all information provided will become public.

will remain public.

Private data about your organization are available to: Board members, Board staff whose work requires access to the information; Minnesota's Department of Public Safety; Attorney General; commissioners of Administration, Minnesota Management & Budget, and Revenue; Legislative Auditor; national and international gambling regulatory agencies; anyone pursuant to court order; other individuals and agencies specifically authorized by state or federal law to have access to the information; individuals and agencies for which law or legal order authorizes a new use or sharing of information after this notice was given; and anyone with your written consent.

15544 Central Ave NE Ham Lake, MN 55304 763-494-9555 info@ci.ham-lake.mn.us

Fee \$30.00 Receipt # 99137 Temporary Commercial Structure Permit Required □ YES or □ NO

FIELD PARTY LICENSE APPLICATION # 24-000+
Name of Applicant: Bruce WESTman
Address: 3237 168 La NW
City: Andover State: NN Zip: 55304
City: Andover State: MN zip: 55304 Phone: 612-834-0694 Email: ginnyw1946 @ lotmail: com
(If more than one applicant, provide the information on reverse side.)
1. Location of Party: (street address or attach a map detailing location): MAXX BAN & GNILL 17646 Central AVC:
17646 central AVE. Hune lake MN 55304 2. Date party is to be held: May 17, 18, 19 - 2024
3. Hours during which party will be held: 5 - 12
4. Expected number of guests: 195
5. Name of Owner of land: Maxx Ban & Gribe
Address: 17646 CRNTral AVE.
6. City: Han Late State: MN Zip: 55304
Phone: 763-434-4970 Email: giNNYN 1946 @hotmail, com
(NOTE: Written permission from Owner must be furnished prior to issuance of license, see page 2.)
 7. Will intoxicating beverages or non-intoxicating malt liquor (3.2 Beer) be present?
b) Will voluntary contributions to defray costs be accepted? Yes No
8. Described the following plans:
a) How will the Party be illuminated? Lights, interior Lights
b) What means will be available to summon emergency vehicles if needed? PhoNOS

c) Describe the means of access to the Party location for emergency vehicles, including

the location of nearby public roads:

d) How will you accommodate parking? parting Lot
e) Will you have live music or other entertainment? (if yes please explain): Yes - music or other entertainment? (if yes please explain): Yes - music or other entertainment? (if yes please explain): Yes - music or other entertainment? (if yes please explain):
9. If in commercial zoning, will a tent be erected on the site? Yes No If yes, a Temporary Commercial Structure Permit will be required through the Building Department.
Applicant's Signature Date
Permission of Property Owner I, Bruce Nestral of (address) 17646 Central Ave, Ham Lake certify that I am the owner of the property upon which the field party is the subject to the above application is to be held, and that I have granted my permission for the conduction of said field party. Property Owner's Signature Other:

Any license issued shall be subject to the following conditions, which shall be printed on the face of the license, and shall read as follows:

"This license shall be rendered void if any of the following conditions are found to exist at the field party site."

- 1. The commission of the crime of assault, disorderly conduct, or breach of the peace by any participant on the field party site;
- 2. The consumption or possession of any intoxicating beverage or non-toxicating malt liquor by any person 21 years of age or younger.
- 3. The failure of any applicant to be physically present at the field party site during the entire duration of the field party.
- 4. The maintenance of any nuisance under any existing or future municipal ordinance.

Upon observing the violation of any of the conditions of a license, a peace officer shall declare the license to be void, and shall order the participants to disperse.



NOTICE TO ALL APPLICANTS FOR MUNICIPAL PERMITS, LICENSES OR OTHER MUNICIPAL ACTION

- 1. If you are requesting municipal action on any request for any of the above, you will be required to furnish certain information about yourself, the project you are involved in, or other matters pertaining to the subject. Some of the information you are asked to provide is classified by state law as either private or confidential. Private data is information which generally cannot be given to the public but can be given to the subject of the data. Confidential data is information which generally cannot be given to either the public or the subject of the data.
- 2. The purpose of this information is to enable the City Staff, Commissions, Council or other government agencies to evaluate relevant factors in considering your request. You are not legally required to provide this information. If you do not provide the requested information, the City may not act upon your request.
- 3. The information you supply will be public and available to any entity requesting to inspect the information.

DATA PRACTICES ADVISORY TENNESSEN WARNING REQUIRED BY MINNESOTA STATUES CHAPTER 13.04

SIGNED BY:	Muse	West	len	.
COMPANY/TITLE:	Maxx	Bar	& Gril	L-Pres.
DATE:	7-24			

15544 Central Ave NE Ham Lake, MN 55304 763-494-9555 info@ci.ham-lake.mn.us

Fee \$30.00 Receipt # 99137 Temporary Commercial Structure Permit Required DYES or DNO

#34-005
FIELD PARTY LICENSE APPLICATION
Name of Applicant: Brack WESTman
Address: 3237 168th La NW
City: Andover State: NN Zip: 55304
City: Andover State: MN Zip: 55304 Phone: 612-834-0694 Email: ginnyw1946 @ lotmailicom
(If more than one applicant, provide the information on reverse side.)
1. Location of Party: (street address or attach a map detailing location):
maxx Bar & Grill
17646 central AVE. 2011
17646 central AVE. Hun lake MN-55304 2. Date party is to be held: September 27, 28, 29-2024
2. Date party is to be neith: 96 p / 2 M/ NCT - 3/1 2 0 1 - 201/
3. Hours during which party will be held: 5 - 12
4. Expected number of guests: 195
5. Name of Owner of land: Maxx Ban & Grill
Address: 17646 CRNTral AVE.
6. City: Han Late State: IN N Zip: 55304
6. City: Ham late State: MN Zip: 55304 Phone: 763-434-4970 Email: giNNYW 1946 Whotomartreom
(NOTE: Written permission from Owner must be furnished prior to issuance of license, see page 2.)
7. Will intoxicating beverages or non-intoxicating malt liquor (3.2 Beer) be present? Yes No
a) If yes, will there be a fee charged? Yes No
b) Will voluntary contributions to defray costs be accepted? Yes No
8. Described the following plans:
a) How will the Party be illuminated? I ghts, interior Lights
b) What means will be available to summon emergency vehicles if needed?
PLONGS

c) Describe the means of access to the Party location for emergency vehicles, including

the location of nearby public roads:

parking Lot
e) Will you have live music or other entertainment? (if yes please explain): Yes - music From BPM - Midnight
9. If in commercial zoning, will a tent be erected on the site? Yes No If yes, a Temporary Commercial Structure Permit will be required through the Building Department.
Applicant's Signature 3-27-24 Date
Permission of Property Owner
I, Bruce Westnan of (address) 17646 Clotral Ave, Ham Late
certify that I am the owner of the property upon which the field party is the subject to the above
application is to be held, and that I have granted my permission for the conduction of said field
Property Owner's Signature Date
Property Owner's Signature Date
Other:

d) How will you accommodate parking?

Any license issued shall be subject to the following conditions, which shall be printed on the face of the license, and shall read as follows:

"This license shall be rendered void if any of the following conditions are found to exist at the field party site."

- 1. The commission of the crime of assault, disorderly conduct, or breach of the peace by any participant on the field party site;
- 2. The consumption or possession of any intoxicating beverage or non-toxicating malt liquor by any person 21 years of age or younger.
- 3. The failure of any applicant to be physically present at the field party site during the entire duration of the field party.
- 4. The maintenance of any nuisance under any existing or future municipal ordinance.

Upon observing the violation of any of the conditions of a license, a peace officer shall declare the license to be void, and shall order the participants to disperse.



NOTICE TO ALL APPLICANTS FOR MUNICIPAL PERMITS, LICENSES OR OTHER MUNICIPAL ACTION

- 1. If you are requesting municipal action on any request for any of the above, you will be required to furnish certain information about yourself, the project you are involved in, or other matters pertaining to the subject. Some of the information you are asked to provide is classified by state law as either private or confidential. Private data is information which generally cannot be given to the public but can be given to the subject of the data. Confidential data is information which generally cannot be given to either the public or the subject of the data.
- 2. The purpose of this information is to enable the City Staff, Commissions, Council or other government agencies to evaluate relevant factors in considering your request. You are not legally required to provide this information. If you do not provide the requested information, the City may not act upon your request.
- 3. The information you supply will be public and available to any entity requesting to inspect the information.

DATA PRACTICES ADVISORY TENNESSEN WARNING REQUIRED BY MINNESOTA STATUES CHAPTER 13.04

SIGNED BY:	Muss	Wes	lin	<u>ب</u>
COMPANY/TITLE:	Maxx	Bar	L.Gril	L-Pres.
DATE:	2-24			



Office (763) 862-8000 Fax (763) 862-8042

Memorandum

Date:

March 28, 2024

To:

Mayor and Councilmembers

From:

David A. Krugler, City Engineer

Subject:

Request for Funding - Hidden Forest East Park expansion

Introduction:

The Minnesota DNR is requesting applications for funding opportunities under their Outdoor Recreation Grant Program.

Discussion:

The Minnedota DNR is accepting applications for funding under their Outdoor Recreation Grant Program. The goal of this funding is to increase and enhance outdoor recreation facilities in local and community parks throughout the state. The program provides matching grants to local units of government for up to 50% of the cost of acquisition, development and/or redevelopment of local parks and recreation areas. The maximum grant award is \$350,000 (for a total project cost of \$700,000). The local match can consist of cash; the value of materials, labor and equipment usage by the local sponsor; donations; or any combination thereof.

The DNR has provided a review of an application that was submitted on February 29th. The deadline for the submittal is April 1, 2024 at 11:59PM. Preliminary grant awards will be announced in the summer of 2024. The attached exhibit and cost estimate outline the proposed park facilities and match the grant maximum of 50% at \$701,252.33. The requirements of the funding is that park roads and parking areas may not exceed 40% of the total project cost or that engineering is not reimbursed beyond 10% of the total cost. The current exhibit shows 18.5% of the total cost for the Park road and parking.

Recommendation:

It is recommended that the Council adopt the attached Resolution to submit the application.

RESOLUTION NO. 24-XX

BE IT RESOLVED that the City of Ham Lake act as legal sponsor for the project contained in the Outdoor Recreation Grant application to be submitted on April 1, 2024 and that David A. Krugler, City Engineer is hereby authorized to apply to the Department of Natural Resources for funding of this project on behalf of the City of Ham Lake

BE IT FURTHER RESOLVED that the applicant maintains an adequate Conflict of Interest Policy and, throughout the term of the contract, will monitor and report any actual or potential conflicts of interest to the State, upon discovery.

BE IT FURTHER RESOLVED that the City of Ham Lake has the legal authority to apply for financial assistance, and it has the financial capability to meet the match requirement (if any) and ensure adequate construction, operation, maintenance and replacement of the proposed project for its design life.

BE IT FURTHER RESOLVED that The City of Ham Lake has not incurred any development costs and has not entered into a written purchase agreement to acquire the property described in the Cost Breakdown section on this application.

BE IT FURTHER RESOLVED that the City of Ham Lake has or will acquire fee title or permanent easement over all the land described in the boundary map or recreational site plan included in the application.

BE IT FURTHER RESOLVED that, upon approval of its application by the State, The City of Ham Lake may enter into an agreement with the State for the above-referenced project, and that the City of Ham Lake certifies that it will comply with all applicable laws and regulations as stated in the grant agreement including dedicating the park property for uses consistent with the funding grant program into perpetuity.

NOW, THEREFORE BE IT RESOLVED that THE CITY ENGINEER is hereby authorized to execute such agreements as necessary to implement the project on behalf of the applicant.

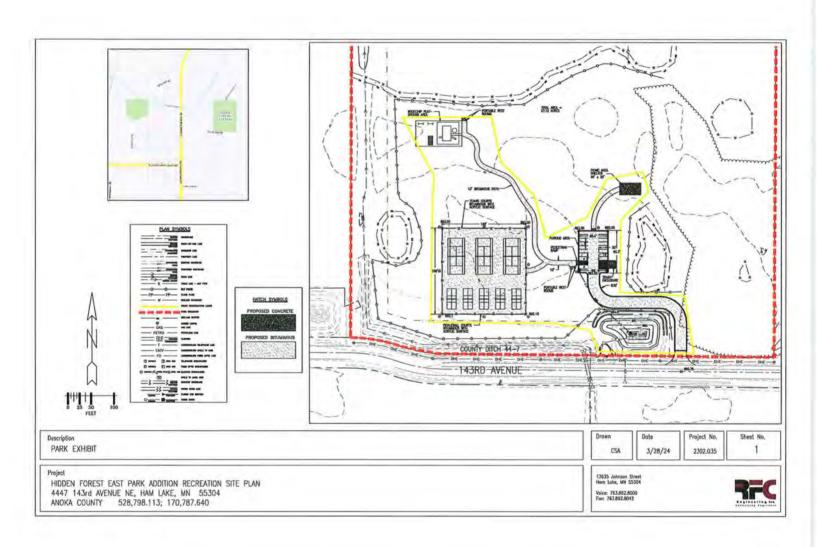
I CERTIFY THAT the above resolution was adopted by the City Council of Ham Lake on April 1, 2024.

SIGNED:		WITNESS	WITNESSED:		
(Signature)		(Signature	(Signature)		
(Title)	(Date)	(Title)	(Date)		

CONSTRUCTION COST ESTIMATE

HIDDEN FOREST EAST PARK IMPROVEMENTS 3/28/2024

ITEM			EST	UNIT	
NUMBER	ITEM DESCRIPTION	UNIT	QTY	PRICE	TOTAL
2021.501	MOBILIZATION	LUMP SUM	1	\$50,000.00	\$50,000.00
2104.503	SAWING BITUMINOUS PAVEMENT (FULL DEPTH)	LIN FT	24	\$5.80	\$139.20
2106.507	EXCAVATION - COMMON	CU YD	900	\$19.90	\$17,910.00
2106.507	EXCAVATION - CHANNEL AND POND	CU YD	1,000	\$21.90	\$21,900.00
2106.507	COMMON EMBANKMENT (CV)	CU YD	1,100	\$10.00	\$11,000.00
2108.504	GEOTEXTILE FABRIC TYPE 5	SQ YD	707	\$3.80	\$2,686.60
2211.604	4" AGGREGATE BASE (CV) CLASS 5 PARKING	SQ YD	1,493	\$6.30	\$9,405.90
2211.604	4" AGGREGATE BASE (CV) CLASS 5 PATH, SHELTER AND COURTS	SQ YD	4,586	\$6.30	\$28,891.80
2301.504	CONCRETE PAVEMENT 4"	SQ YD	171	\$92.71	\$15,853.41
2360.504	TYPE SP 9.5 WEARING COURSE MIXTURE (3,C) 1.0" THICK PARKING	SQ YD	1,494	\$6.60	\$9,860.40
2360.504	TYPE SP 9.5 WEARING COURSE MIXTURE (3,C) 1.0" THICK PATH, SHELTER AND COURTS	SQ YD	4,453	\$6.60	\$29,389.80
2360.504	TYPE SP 12.5 WEARING COURSE MIXTURE (3,C) 2.0" THICK PARKING	SQ YD	1,494	\$10.00	\$14,940.00
2360.504	TYPE SP 12.5 WEARING COURSE MIXTURE (3,C) 2.0" THICK PATH, SHELTER AND COURTS	SQ YD	4,453	\$10.00	\$44,530.00
2501.502	15" RC PIPE APRON	EACH	1	\$1,276.60	\$1,276.60
2501.602	TRASH GUARD FOR 15" PIPE APRON	EACH	1	\$1,000.00	\$1,000.00
2503.503	15" RC PIPE SEWER DESIGN 3006 CLASS IV	LIN FT	246	\$120.00	\$29,520.00
2506.502	CONSTRUCT DRAINAGE STRUCTURE DESIGN SPECIAL-2X3	EACH	1	\$6,959.98	\$6,959.98
2506.502	CONSTRUCT DRAINAGE STRUCTURE DESIGN SPECIAL 1-48"	EACH	2	\$8,213.13	\$16,426.26
2511.504	GEOTEXTILE FILTER TYPE 4	SQ YD	30	\$15.67	\$463.83
2511.507	RANDOM RIPRAP CLASS III	CU YD	5.4	\$171.43	\$925.72
2531.503	CONCRETE CURB AND GUTTER DESIGN B612	LIN FT	973	\$31.00	\$30,163.00
2540.601	INSTALL PLAYGROUND EQUIPMENT	LUMP SUM	1	\$129,100.00	\$129,100.00
2545.502	LUMINAIRE (LED) 40 FOOT	EACH	8	\$2,100.00	\$16,800.00
2550.601	PICNIC SHELTER	LUMP SUM	1	\$71,661.00	\$71,661.00
2557.603	INSTALL 10' CHAIN LINK FENCE	LINFT	718	\$30.00	\$21,540.00
2563.601	TRAFFIC CONTROL	LUMP SUM	1	\$5,000.00	\$5,000.00
2573.501	STABILIZED CONSTRUCTION EXIT	LUMP SUM	1	\$2,024.80	\$2,024.80
2573.502	STORM DRAIN INLET PROTECTION	EACH	3	\$288.21	\$864.63
2573.502	CULVERT END CONTROLS	EACH	3	\$581.60	\$1,744.80
2573.503	SILT FENCE, TYPE MS	LIN FT	2,249	\$3.78	\$8,501.22
2575.605	TURF ESTABLISHMENT (25-131 SEEDING MIX)	ACRE	3.05	\$8,784.38	\$26,792.36
2575,605	TURF ESTABLISHMENT (33-261 SEEDING MIX)	ACRE	0.56	\$14,183.59	\$7,942.81
2582.503	4" WHITE SOLID LINE EPOXY PAINT	LIN FT	880	\$2.60	\$2,288.00
	TOTAL ESTIMATED CONSTRUCTION COST PROJECT DEVELOPMENT, CONST ENGINEERING, AND INSPECTION (10%) TOTAL PROJECT COST				\$637,502.12 \$63,750.21 \$701,252.33



Cynthia Adriaens

From: MN_DNR, Parkgrants (DNR) < Parkgrants.DNR@state.mn.us>

Sent: Monday, March 18, 2024 8:20 AM

To: David Krugler

Cc: Cynthia Adriaens; Nicole Wheeler Subject: RE: Park Funding Application

Follow Up Flag: Follow up Flag Status: Flagged

Hello,

Thank you for your early submission of the Outdoor Recreation Grant application. Feedback is provided below.

Please reach out with any questions.

Sincerely,

DNR Grants Staff

Needs to be clear throughout the application that the land was recently acquired and there are no existing park facilities.

Further, because the land is already acquired, the donated land is not eligible for cost match. The \$1,000,000 for donated land should be removed from the total project cost and cost match accordingly.

Narrative

3 - Who is accessing the least and why?

Connect People to the Outdoors

3 - Expand further

Acquire land and/or create opportunities

- 7 Expand further, provide brief details on the diverse community the park will serve.
- 8 Any information on the additional facilities being developed? Any need for managing storm water on site?

Take Care of What We Have

4 - Answer should be added to the answer to #3 in this section. The answer to this question can be not applicable if needed.

Budget

Parking lot - Provide dimensions & materials

Playground - Provide number of components as well as dimensions & materials for surfacing

Tennis court - Provide dimensions & materials

Picnic Shelter - Provide dimensions

Misc - Provide additional information on what these costs cover

4 - Provide anticipated life span per facility

Land acquisition should be N/A since the land is already acquired.

Description of Environment/Environmental Impact

A2 - Needs to be answered

C - Expand to answer all components of the question, including likely impacts of the proposed project.

ESF

Table - Ensure all noted positive impacts are discussed/addressed throughout the application.

4 - Provide qualifications

Public Participation & Benefit

1 - Does not answer question.

Availability for Public Use

Information on why park is not open Sat/Sun?

Photos

Need photos of land showing where facilities are proposed to be developed.

Plans

Need additional plans for picnic shelter.

IPaC/SHPO

Missing attachments for both.

From: David Krugler < DKrugler@rfcengineering.com>

Sent: Thursday, February 29, 2024 11:04 PM

To: MN_DNR, Parkgrants (DNR) <Parkgrants.DNR@state.mn.us>

Cc: Cynthia Adriaens < CAdriaens@rfcengineering.com>; Nicole Wheeler < NWheeler@ci.ham-lake.mn.us>

Subject: Park Funding Application

You don't often get email from dkrugler@rfcengineering.com. Learn why this is important

This message may be from an external email source.

Do not select links or open attachments unless verified. Report all suspicious emails to Minnesota IT Services Security Operations Center.

On behalf of the City of Ham Lake, we are submitting this draft Outdoor Recreation Grant application for comments.

Please feel free to reach out to me if you have any questions. I look forward to your comments to make this a successful application for your consideration. Thank you for your time.



David A. Krugler P.E. RFC Engineering, Inc. (763) 862-8000 (763) 862-8042 (fax) (763) 207-9853 (Direct)

Meeting Date: April 1, 2024

CITY OF HAM LAKE

STAFF REPORT

To: Mayor and Councilmembers

From: Denise Webster, City Administrator

Item/Title/Subject: Approval of a Resolution requesting use of HRA funds to pay

for the voluntary contribution to the economic development

costs for the Voluntary Cost Sharing Agreement

Introduction/: Discussion:

In 2019 the City Council approved the Memorandum of Understanding (MOU) and a Resolution entering into the Voluntary Cost Sharing Agreement with the Anoka County Housing and Redevelopment Authority. In 2023, the City approved a 12-month extension to the MOU to allow for key planning documents to be completed first (county-wide housing study and updated strategic plan) and the Partnership can have a conversation on what a long-term MOU would like with those new priorities identified.

The City can opt out or cancel this agreement by providing a 30 days' written notice to the County Administrator. City Staff feels that this is a great and beneficial partnership with the County.

Each year a Resolution needs to be adopted by the City Council requesting that HRA funds be used to pay for the voluntary contribution to the economic development costs.

Recommendation:

I recommend approving a Resolution requesting the use of HRA funds to pay for the voluntary contribution to the economic development costs for the Voluntary Cost Sharing Agreement.

RESOLUTION NO. 24-XX

CITY OF HAM LAKE COUNTY OF ANOKA STATE OF MINNESOTA

RESOLUTION REQUESTING THE USE OF ANOKA COUNTY HOUSING AND REDEVELOPMENT AUTHORTIY FUNDS FOR A PROJECT IN THE CITY OF HAM LAKE

WHEREAS, Ham Lake is an Anoka County municipality, and participates in the Anoka County Housing and Redevelopment Authority program; and

WHEREAS, the City is in need of grant funding to assist with the Voluntary Cost Sharing Agreement for Anoka County Economic Development for 2024; and

WHEREAS; this project meets the requirements outlined in State Statute as a housing, redevelopment or economic development activity; and

WHEREAS; there are sufficient funds available through the Anoka County Housing and Redevelopment Authority.

NOW THEREFORE BE IT RESOLVED that the City of Ham Lake formally requests a grant in the amount of \$942.00 from the Anoka County Housing and Redevelopment Authority.

Adopted by the City Council of the City of Ham Lake this 1st day of April, 2024.

	Brian Kirkham, Mayor	
Denise Webster, City Clerk		



Anoka County MINNESOTA

Respectful, Innovative, Fiscally Responsible

Customer/Division Code:

ECON

Page 1 of 1

Customer Invoice CITY OF HAM LAKE ATTN DENISE WEBSTER As of: 3/11/2024 Customer: 126842 15544 CENTRAL AVE NE Amount Due: \$942.00 Due By: 4/10/2024 HAM LAKE, MN 55304 763-324-1700 Questions? Please Contact:

Date

Transaction

Amount

Balance

Prior Balance as of 02/01/2024:

0.00

Invoice: EC030724M

3/7/2024 2024 ECONOMIC DEV COST SHARE

\$942.00

Invoice: EC030724M Total:

\$942.00

\$942.00



Current	31 - 60 days	61 - 90 days	over 90 days	Total Due
\$942.00	\$0.00	\$0.00	\$0.00	\$942.00
			Amount Due By:	4/10/202

Customer: 126842

Balance: \$942.00

Due By: 4/10/2024

Payment Amount: \$

Make Checks Payable To:

You can pay your invoice online.

Anoka County Treasury Office 2100 3rd Ave Suite 300 Anoka, MN 55303-5029

Go to www.AnokaCountyMN.gov/payments or scan this QR Code with your smartphone.



RESOLUTION NO. 24-XX RESOLUTION APPROVING CONTRIBUTIONS

WHEREAS, the City of Ham Lake is generally authorized to accept contributions of real and personal property pursuant to Minnesota Statutes Sections 412.21 and 465.03 for the benefit of its citizens, and

WHEREAS, the following persons and entities have offered to contribute the cash sums set forth below to the City:

Name of Donor

Amount

Ham Lake Fire Relief Association

\$5,000

(Wildland Gear Personal Protection Equipment)

For the Ham Lake Fire Department

WHEREAS, all such sums have been contributed to assist the City in the establishment and operation of programs within the City's corporate limits either alone or in cooperation with others, as allowed by law; and

WHEREAS, the City Council hereby finds that it is appropriate to accept the contributions offered.

NOW, THEREFORE, BE IT RESOLVED by the City Council of the City of Ham Lake, Minnesota, as follows:

- 1. The contributions described above are hereby accepted by the City of Ham Lake and shall be used to establish and operate programs within the City's corporate limits either alone or in cooperation with others, as allowed by law.
- 2. That the City Clerk is hereby directed to issue receipts to each donor acknowledging the City's receipt of the donor's contribution.

Adopted by the City Council of the City of Ham Lake this 1st day of April, 2024.

	Brian Kirkham, Mayor	
Denise Webster, City Clerk		



Office (763) 862-8000 Fax (763) 862-8042

Memorandum

Date:

March 28, 2024

To:

Mayor and Councilmembers

From:

David A. Krugler, City Engineer

Subject:

County Ditch #58 cross culvert under 152nd Avenue

Introduction:

Bids were opened yesterday for replacement of the twin 72-inch CMP culverts at the crossing of County Ditch #58 and 152nd Avenue.

Discussion:

Three bids were received and are shown in the attached breakdown. The range of bids was \$303,426.14 to \$418,342.00 with an average bid of \$343,863.73. The lowest bidder was Northdale Construction. Northdale Construction is a responsible contractor with recent projects such as the City of Crystal Utility Reconstruction and the City of Robbinsdale Street Reconstruction. Municipal references are attached.

The Engineer's Construction Cost Estimate was \$336,429.38. Major differences between the Engineer's Estimate and the low bid were mobilization, culvert and concrete curbing. Overall, the low bidder was 9.8% under the Engineer's Construction Cost Estimate.

The attached cost participation shows the items that are eligible for reimbursement from the MnDOT Bridge fund which is \$221,541.93 which is limited to the culvert, structural fill around the culvert, mobilization and traffic control. The remaining construction costs of \$81,884.21 will be the responsibility of the City.

Recommendation:

It is recommended to adopt the attached Resolution awarding the contract to Northdale Construction in the amount of \$303,426.14 for replacement of the twin 72-inch CMP culverts at the County Ditch #58 crossing at 152nd Avenue.

RESOLUTION NO. 24-XX

WHEREAS, pursuant to an advertisement for bids for the replacement of County Ditch 58 cross-culvert underneath 152nd Avenue NE Project, bids were received, opened and tabulated according to law, and the following bids were received complying with the advertisement:

Northdale Construction	\$ 303,426.14
Landwehr Construction, Inc.	\$ 309,841.05
Douglas-Kerr Underground	\$ 418,324.00

AND WHEREAS, it appears that Northdale Construction, Albertville, Minnesota is the lowest responsible bidder;

NOW THEREFORE, BE IT RESOLVED BY THE CITY COUNCIL OF HAM LAKE, MINNESOTA:

- 1. That the Mayor and Clerk are hereby authorized and directed to enter into a contract with Northdale Construction, Albertville, Minnesota in the name of the City of Ham Lake for the replacement of County Ditch 58 cross-culvert underneath 152nd Avenue NE Project, according to the plans and specifications therefore approved by the City Council and on file in the office of the City Clerk.
- 2. The City Clerk is hereby authorized and directed to return forthwith to all bidders the deposits made with their bids, except that the deposits of the successful bidder and the next lowest bidder shall be retained until a contract has been signed.
- 3. The City Attorney is hereby directed to review all bids and contracts for the Improvement Project.

Adopted by a unanimous vote of the Ham Lake City Council this 1st day of April, 2024.

	Brian Kirkham, Mayor	
Denise Webster, City Clerk		

BID TABULATION

COUNTY DITCH #58 CROSSING UNDER 152ND AVENUE

HAM LAKE IMPROVEMENT PROJECT 2302.038

March 27, 2024

ITEM			EST.	Engineering UNIT	Estimate	Northdale Con UNIT	ustruction	Landwehr Co	nstruction	Douglass-Kerr UNIT	Inderground
NUMBER	ITEM DESCRIPTION	UNIT	QTY.	PRICE	TOTAL	PRICE	TOTAL	PRICE	TOTAL	PRICE	TOTAL
2021,501	MOBILIZATION	LUMP SUM	1	\$50,000.00	\$50,000.00	\$42,658.75	\$42,658.75	\$18,000.00	\$18,000.00	\$65,757.00	\$65,757.00
2101.505	CLEARING	ACRE	0.1	\$8,703.90	\$870.39	\$15,750.00	\$1,575.00	\$24,000.00	\$2,400.00	\$37,000.00	\$3,700.00
2101.505	GRUBBING	ÁCRE	0.1	\$4,201.90	\$420.19	\$15,750.00	\$1,575.00	\$24,000.00	\$2,400.00	\$37,000.00	\$3,700.00
2104.503	SAWING CONCRETE PAVEMENT (FULL DEPTH) DRIVEWAY	LIN FT	10	\$5.00	\$50.00	\$5.00	\$50.00	\$9.00	\$90.00	\$4.00	\$40.00
2104.503	SAWING BITUMINOUS PAVEMENT (FULL DEPTH) DRIVEWAY	LINFT	24	\$3.00	\$72.00	\$5.00	\$120,00	\$5.00	\$120.00	\$3.00	\$72.00
2104.503	SAWING BITUMINOUS PAVEMENT (FULL DEPTH)	LIN FT	58	\$3.00	\$174.00	\$5.00	\$290.00	\$5.00	\$290.00	\$3.00	\$174.00
2104,503	REMOVE PIPE CULVERTS	LIN FT	173	\$50.00	\$8,650.00	\$75.14	\$12,999,22	\$18.00	\$3,114.00	\$100,00	\$17,300.00
2104.504	REMOVE CONCRETE DRIVEWAY PAVEMENT	SQ YD	31	\$12.30	\$381.30	\$10.00	\$310.00	\$12.00	\$372.00	\$13.00	\$403.00
2104.504	REMOVE BITUMINOUS DRIVEWAY PAVEMENT	SQ YD	49	\$7.00	\$343.00	\$10.00	\$490.00	\$5.60	\$274.40	\$9.00	\$441,00
2104.505	REMOVE BITUMINOUS PAVEMENT	SQ YD	255	\$7.00	\$1,785.00	\$10.00	\$2,550.00	\$6.80	\$1,734.00	\$4.00	\$1,020.00
2106.507	EXCAVATION - COMMON	CUYD	271	\$23.00	\$6,233.00	\$45.00	\$12,195.00	\$7.80	\$2,113,80	\$36.00	\$9,756,00
2106.507	GRANULAR EMBANKMENT (CV)	CUYD	263	\$15.00	\$3,945.00	\$41.16	\$10,825.08	\$49.00	\$12,887.00	\$44.00	\$11,572.00
2211.509	AGGREGATE BASE CLASS 5	TON	88	\$20.00	\$1,760.00	\$34.62	\$3,046,56	\$38,00	\$3,344.00	\$64.00	\$5.632,00
2211.604	AGGREGATE BASE (CV) CLASS 5 4.0" THICK-DRIVEWAY	SQ YD	49	\$20.00	\$980.00	\$24.40	\$1,195.60	\$17.00	\$833.00	\$10.00	\$490.00
2360.504	TYPE SP 9.5 WEARING COURSE MIXTURE (2;C) 2.0" THICK-DRIVEWAY	SQ YD	49	\$5.00	\$245.00	\$43.05	\$2,109.45	\$34.95	\$1,712.55	\$49.00	\$2,401.00
2360.509	TYPE SP 9.5 WEARING COURSE MIXTURE (2;C)	TON	23	595.00	\$2,185.00	\$261.45	\$6,013.35	\$215.50	\$4,956.50	\$214.00	\$4,922.00
2360,509	TYPE SP 12.5 WEARING COURSE MIXTURE (2;C)	TON	31	\$82.00	\$2,542.00	\$222.60	\$6,900.60	\$215.50	\$6,680.50	\$184.00	\$5.704.00
2412.502	10X6 PRECAST CONCRETE BOX CULVERT END SECTION TYPE 1	EACH	1	\$27,000.00	\$27,000.00	\$21,781.80	\$21,781.80	\$21,500.00	\$21,500.00	\$26,990.00	\$26,990.00
2412,502	10X6 PRECAST CONCRETE BOX CULVERT END SECTION TYPE 3, 30° S	EACH	1	\$37,500.00	\$37,500.00	\$34,262.30	\$34,262.30	\$25,300.00	\$25,300.00	\$46.051.00	\$46,051.00
2412.503	10X6 PRECAST CONCRETE BOX CULVERT	LIN FT	84	\$1,990,00	\$167,160.00	\$1,439.87	\$120,949.08	\$2,177.00	\$182,868.00	\$2,357.00	\$197,988.00
2531.504	6" CONCRETE DRIVEWAY PAVEMENT	SQ YD	31	\$123.00	\$3,813.00	\$203.75	\$6,316.25	\$201.00	\$6,231.00	\$188.00	\$5,828.00
2535.503	BITUMINOUS CURB	LINFT	161	\$4.00	\$644.00	\$23.10	\$3.719.10	\$5,80	\$933.80	\$7.00	\$1,127,00
2563.601	TRAFFIC CONTROL	LUMP SUM	1	\$9,770.20	\$9,770.20	\$1,890,00	\$1,890.00	\$2,000.00	\$2,000.00	\$950.00	\$950.00
2573.501	STABILIZED CONSTRUCTION EXIT	LUMP SUM	1	\$4,403.60	\$4,403.60	\$2,500.00	\$2,500.00	\$3,500.00	\$3,500.00	\$2,930.00	\$2,930.00
2573.502	STORM DRAIN INLET PROTECTION	EACH	2	\$180.00	\$360.00	\$300.00	\$600.00	\$195.00	\$390.00	\$187.00	\$374.00
2573.503	FLOTATION SILT CURTAIN TYPE MOVING WATER	LIN FT	50	\$25.00	\$1,250.00	\$30.00	\$1,500,00	\$22,25	\$1.112.50	\$20.00	\$1,000.00
2575.504	ROLLED EROSION PREVENTION CATEGORY 20	SQ YD	501	\$5.00	\$2,505.00	\$4.00	\$2,004.00	\$4.00	\$2,004.00	\$2.00	\$1,002.00
2575.605	TURF ESTABLISHMENT	ACRE	0.2	\$6,938,50	\$1,387,70	\$15,000,00	\$3,000.00	\$13,400.00	\$2,680.00	\$5,000.00	\$1,000.00
	TOTAL				\$336,429.38		\$303,426.14		\$309,841.05		\$418,324.00

^{*} Denotes Bidders Error



Northdale Construction Co. Inc.

9760 71st Street NE, Albertville, MN 55301 (763) 428-4868 FAX (763) 428-4997

JOB REFERENCES

Agency:	City of Excelsior (2020)	Contact:	Brad Reifsteck
Type of Construction:	Street Reconstruction	Title:	Engineer
Value of Construction:	\$2,918,844.75	Phone:	(763) 512-5243
Start Date:	5/1/2020	Completion Date:	7/31/2021
Agency:	City of Coon Rapids (2021)	Contact:	Jason Huebscher
Type of Construction:	Street Reconstruction	Title:	Engineer
Value of Construction:	\$5,154,328.35	Phone:	(612) 709-2704
Start Date:	4/26/2021	Completion Date:	11/6/2021
			- 1-15:
Agency:	City of Excelsior (2021)	Contact:	Brad Reifsteck
Type of Construction:	Street Reconstruction	Title:	Engineer
Value of Construction:	\$4 <i>,</i> 362,079.06	Phone:	(763) 512-5243
Start Date:	7/1/2021	Completion Date:	6/30/2023
Agency:	City of Robbinsdale (2022)	Contact:	Robin Verkinnes
Type of Construction:	Street Reconstruction	Title:	Engineer
Value of Construction:	\$1,861,965.33	Phone:	(763) 531-1263
Start Date:		Completion Date:	
Start Date.	7/1/2022	Completion Date.	5/16/2023
Agency:	City of Montrose	Contact:	Spencer Johnson
Type of Construction:	Downtown Improvements	Title:	Engineer
Value of Construction:	\$2,726,228.59	Phone:	(320) 231-3956
Start Date:	4/18/2022	Completion Date:	6/6/2023
	•,,		-, -,
Agency:	City of Crystal	Contact:	Spencer Szymonowicz
Agency: Type of Construction:	City of Crystal Utility Reconstruction	Contact: Title:	Spencer Szymonowicz Engineer
	Utility Reconstruction		Engineer
Type of Construction:		Title: Phone:	
Type of Construction: Value of Construction:	Utility Reconstruction \$1,639,588.53	Title:	Engineer (952) 912-2600
Type of Construction: Value of Construction:	Utility Reconstruction \$1,639,588.53	Title: Phone:	Engineer (952) 912-2600
Type of Construction: Value of Construction: Start Date:	Utility Reconstruction \$1,639,588.53 4/24/2023 City of Cold Spring	Title: Phone: Completion Date:	Engineer (952) 912-2600 8/30/2023 Brian Lintgen
Type of Construction: Value of Construction: Start Date: Agency:	Utility Reconstruction \$1,639,588.53 4/24/2023 City of Cold Spring Sanitary Improvements	Title: Phone: Completion Date: Contact:	Engineer (952) 912-2600 8/30/2023 Brian Lintgen Engineer
Type of Construction: Value of Construction: Start Date: Agency: Type of Construction:	Utility Reconstruction \$1,639,588.53 4/24/2023 City of Cold Spring Sanitary Improvements \$2,676,877.59	Title: Phone: Completion Date: Contact: Title: Phone:	Engineer (952) 912-2600 8/30/2023 Brian Lintgen Engineer (320) 529-4397
Type of Construction: Value of Construction: Start Date: Agency: Type of Construction: Value of Construction:	Utility Reconstruction \$1,639,588.53 4/24/2023 City of Cold Spring Sanitary Improvements	Title: Phone: Completion Date: Contact: Title:	Engineer (952) 912-2600 8/30/2023 Brian Lintgen Engineer
Type of Construction: Value of Construction: Start Date: Agency: Type of Construction: Value of Construction:	Utility Reconstruction \$1,639,588.53 4/24/2023 City of Cold Spring Sanitary Improvements \$2,676,877.59	Title: Phone: Completion Date: Contact: Title: Phone:	Engineer (952) 912-2600 8/30/2023 Brian Lintgen Engineer (320) 529-4397
Type of Construction: Value of Construction: Start Date: Agency: Type of Construction: Value of Construction: Start Date:	Utility Reconstruction \$1,639,588.53 4/24/2023 City of Cold Spring Sanitary Improvements \$2,676,877.59 10/15/2022	Title: Phone: Completion Date: Contact: Title: Phone: Completion Date:	Engineer (952) 912-2600 8/30/2023 Brian Lintgen Engineer (320) 529-4397 On going
Type of Construction: Value of Construction: Start Date: Agency: Type of Construction: Value of Construction: Start Date: Agency:	Utility Reconstruction \$1,639,588.53 4/24/2023 City of Cold Spring Sanitary Improvements \$2,676,877.59 10/15/2022 City of Henning	Title: Phone: Completion Date: Contact: Title: Phone: Completion Date: Contact:	Engineer (952) 912-2600 8/30/2023 Brian Lintgen Engineer (320) 529-4397 On going Bob Schlieman Engineer
Type of Construction: Value of Construction: Start Date: Agency: Type of Construction: Value of Construction: Start Date: Agency: Type of Construction:	Utility Reconstruction \$1,639,588.53 4/24/2023 City of Cold Spring Sanitary Improvements \$2,676,877.59 10/15/2022 City of Henning Utility Improvements	Title: Phone: Completion Date: Contact: Title: Phone: Completion Date: Contact: Title:	Engineer (952) 912-2600 8/30/2023 Brian Lintgen Engineer (320) 529-4397 On going Bob Schlieman
Type of Construction: Value of Construction: Start Date: Agency: Type of Construction: Value of Construction: Start Date: Agency: Type of Construction: Value of Construction:	Utility Reconstruction \$1,639,588.53 4/24/2023 City of Cold Spring Sanitary Improvements \$2,676,877.59 10/15/2022 City of Henning Utility Improvements \$2,585,159.63	Title: Phone: Completion Date: Contact: Title: Phone: Completion Date: Contact: Title: Phone:	Engineer (952) 912-2600 8/30/2023 Brian Lintgen Engineer (320) 529-4397 On going Bob Schlieman Engineer (218) 844-2585 On going
Type of Construction: Value of Construction: Start Date: Agency: Type of Construction: Value of Construction: Start Date: Agency: Type of Construction: Value of Construction: Value of Construction: Value of Construction: Agency: Agency:	Utility Reconstruction \$1,639,588.53 4/24/2023 City of Cold Spring Sanitary Improvements \$2,676,877.59 10/15/2022 City of Henning Utility Improvements \$2,585,159.63	Title: Phone: Completion Date: Contact: Title: Phone: Completion Date: Contact: Title: Phone:	Engineer (952) 912-2600 8/30/2023 Brian Lintgen Engineer (320) 529-4397 On going Bob Schlieman Engineer (218) 844-2585
Type of Construction: Value of Construction: Start Date: Agency: Type of Construction: Value of Construction: Start Date: Agency: Type of Construction: Value of Construction: Value of Construction: Start Date:	Utility Reconstruction \$1,639,588.53 4/24/2023 City of Cold Spring Sanitary Improvements \$2,676,877.59 10/15/2022 City of Henning Utility Improvements \$2,585,159.63 6/1/2023	Title: Phone: Completion Date: Contact: Phone: Completion Date: Contact: Title: Phone: Contact: Title: Phone: Completion Date:	Engineer (952) 912-2600 8/30/2023 Brian Lintgen Engineer (320) 529-4397 On going Bob Schlieman Engineer (218) 844-2585 On going
Type of Construction: Value of Construction: Start Date: Agency: Type of Construction: Value of Construction: Start Date: Agency: Type of Construction: Value of Construction: Value of Construction: Value of Construction: Agency: Agency:	Utility Reconstruction \$1,639,588.53 4/24/2023 City of Cold Spring Sanitary Improvements \$2,676,877.59 10/15/2022 City of Henning Utility Improvements \$2,585,159.63 6/1/2023 City of Richmond	Title: Phone: Completion Date: Contact: Title: Phone: Completion Date: Contact: Title: Phone: Contact: Completion Date: Completion Date:	Engineer (952) 912-2600 8/30/2023 Brian Lintgen Engineer (320) 529-4397 On going Bob Schlieman Engineer (218) 844-2585 On going David Blommel
Type of Construction: Value of Construction: Start Date: Agency: Type of Construction: Value of Construction: Start Date: Agency: Type of Construction: Value of Construction: Value of Construction: Agency: Type of Construction:	Utility Reconstruction \$1,639,588.53 4/24/2023 City of Cold Spring Sanitary Improvements \$2,676,877.59 10/15/2022 City of Henning Utility Improvements \$2,585,159.63 6/1/2023 City of Richmond Utility Improvements	Title: Phone: Completion Date: Contact: Title: Phone: Completion Date: Contact: Title: Phone: Completion Date: Completion Date: Contact: Title: Title: Title: Title:	Engineer (952) 912-2600 8/30/2023 Brian Lintgen Engineer (320) 529-4397 On going Bob Schlieman Engineer (218) 844-2585 On going David Blommel Engineer
Type of Construction: Value of Construction: Start Date: Agency: Type of Construction: Value of Construction: Start Date: Agency: Type of Construction: Value of Construction: Start Date: Agency: Type of Construction: Start Date: Agency: Type of Construction: Value of Construction: Value of Construction: Value of Construction:	Utility Reconstruction \$1,639,588.53 4/24/2023 City of Cold Spring Sanitary Improvements \$2,676,877.59 10/15/2022 City of Henning Utility Improvements \$2,585,159.63 6/1/2023 City of Richmond Utility Improvements \$3,878,683.52 6/12/2023	Title: Phone: Completion Date: Contact: Title: Phone: Completion Date: Contact: Title: Phone: Completion Date: Completion Date: Completion Date: Contact: Title: Phone: Completion Date: Completion Date:	Engineer (952) 912-2600 8/30/2023 Brian Lintgen Engineer (320) 529-4397 On going Bob Schlieman Engineer (218) 844-2585 On going David Blommel Engineer (320) 229-4300 On going
Type of Construction: Value of Construction: Start Date: Agency: Type of Construction: Value of Construction: Start Date: Agency: Type of Construction: Value of Construction: Start Date: Agency: Type of Construction: Start Date: Agency: Type of Construction: Value of Construction: Value of Construction: Value of Construction: Value of Construction: Agency:	Utility Reconstruction \$1,639,588.53 4/24/2023 City of Cold Spring Sanitary Improvements \$2,676,877.59 10/15/2022 City of Henning Utility Improvements \$2,585,159.63 6/1/2023 City of Richmond Utility Improvements \$3,878,683.52 6/12/2023 City of Robbinsdale (2023)	Title: Phone: Completion Date: Contact: Title: Phone: Completion Date: Contact: Title: Phone: Completion Date: Completion Date: Contact: Title: Completion Date: Contact: Title: Completion Date: Completion Date:	Engineer (952) 912-2600 8/30/2023 Brian Lintgen Engineer (320) 529-4397 On going Bob Schlieman Engineer (218) 844-2585 On going David Blommel Engineer (320) 229-4300 On going Robin Verkinnes
Type of Construction: Value of Construction: Start Date: Agency: Type of Construction: Value of Construction: Start Date: Agency: Type of Construction: Value of Construction: Value of Construction: Start Date: Agency: Type of Construction: Value of Construction: Start Date: Agency: Type of Construction:	Utility Reconstruction \$1,639,588.53 4/24/2023 City of Cold Spring Sanitary Improvements \$2,676,877.59 10/15/2022 City of Henning Utility Improvements \$2,585,159.63 6/1/2023 City of Richmond Utility Improvements \$3,878,683.52 6/12/2023 City of Robbinsdale (2023) Street Reconstruction	Title: Phone: Completion Date: Contact: Title: Phone: Completion Date: Contact: Title: Phone: Completion Date: Contact: Title: Completion Date: Contact: Title: Phone: Completion Date: Contact: Title: Title: Title: Contact: Title:	Engineer (952) 912-2600 8/30/2023 Brian Lintgen Engineer (320) 529-4397 On going Bob Schlieman Engineer (218) 844-2585 On going David Blommel Engineer (320) 229-4300 On going Robin Verkinnes Engineer
Type of Construction: Value of Construction: Start Date: Agency: Type of Construction: Value of Construction: Start Date: Agency: Type of Construction: Value of Construction: Start Date: Agency: Type of Construction: Start Date: Agency: Type of Construction: Value of Construction: Value of Construction: Value of Construction: Value of Construction: Agency:	Utility Reconstruction \$1,639,588.53 4/24/2023 City of Cold Spring Sanitary Improvements \$2,676,877.59 10/15/2022 City of Henning Utility Improvements \$2,585,159.63 6/1/2023 City of Richmond Utility Improvements \$3,878,683.52 6/12/2023 City of Robbinsdale (2023)	Title: Phone: Completion Date: Contact: Title: Phone: Completion Date: Contact: Title: Phone: Completion Date: Completion Date: Contact: Title: Completion Date: Contact: Title: Completion Date: Completion Date:	Engineer (952) 912-2600 8/30/2023 Brian Lintgen Engineer (320) 529-4397 On going Bob Schlieman Engineer (218) 844-2585 On going David Blommel Engineer (320) 229-4300 On going Robin Verkinnes

COLOR CODE FOR COST PARTICIPATION COUNTY DITCH #58 CROSSING UNDER 152ND AVENUE STATE PROJECT NO. HAM LAKE IMPROVEMENT PROJECT 2302.038 HAM LAKE, MINNESOTA March 6, 2024

*COST PART. NUMBER	ITEM NUMBER	ITEM DESCRIPTION	UNIT	EST. QTY.	UNIT	TOTAL
		MOBILIZATION	LUMP SUM	1.0	\$42,658.75	\$42,658.73
	2101.505	CLEARING	ACRE	0.1	\$15,750.00	\$1,575.0
	2101.505	GRUBBING	ACRE	0.1	\$15,750.00	\$1,575.00
	2104.503	SAWING CONCRETE PAVEMENT (FULL DEPTH) DRIVEWAY	LINFT	10	\$5.00	\$50.00
	2104.503	SAWING BITUMINOUS PAVEMENT (FULL DEPTH) DRIVEWAY	LINFT	24	\$5.00	\$120.0
	2104.503	SAWING BITUMINOUS PAVEMENT (FULL DEPTH)	LINFT	58	\$5.00	\$290.0
	2104.503	REMOVE PIPE CULVERTS	LINFT	173	\$75.14	\$12,999.23
	2104,504	REMOVE CONCRETE DRIVEWAY PAVEMENT	SQ YD	31	\$10.00	\$310.0
	2104.504	REMOVE BITUMINOUS DRIVEWAY PAVEMENT	SQ YD	49	\$10.00	\$490.0
	2104.505	REMOVE BITUMINOUS PAVEMENT	SQ YD	255	\$10,00	\$2,550,0
	2106,507	EXCAVATION - COMMON	CUYD	271	\$45.00	\$12,195.0
	2106.507	GRANULAR EMBANKMENT (CV)	CUYD	263	\$41.16	\$10,825.0
	2211.509	AGGREGATE BASE CLASS 5	TON	88	\$34.62	\$3,046.5
	2211,604	AGGREGATE BASE (CV) CLASS 5 4.0" THICK-DRIVEWAY	SQ YD	49	\$24.40	\$1,195.6
	2360.504	TYPE SP 9.5 WEARING COURSE MIXTURE (2;C) 2.0" THICK-DRIVEWAY	SQ YD	49	\$43.05	\$2,109.4
	2360.509	TYPE SP 9.5 WEARING COURSE MIXTURE (2;C)	TON	23	\$261.45	\$6,013.3
	2360,509	TYPE SP 12.5 WEARING COURSE MIXTURE (2;C)	TON	31	S222.60	\$6,900.6
	2412.502	10X6 PRECAST CONCRETE BOX CULVERT END SECTION TYPE I	EACH	- 1	\$21,781.80	\$21,781.8
	2412.502	10X6 PRECAST CONCRETE BOX CULVERT END SECTION TYPE 3, 30° SKEW	EACH	1	\$34,262.30	\$34,262.3
	2412.503	10X6 PRECAST CONCRETE BOX CULVERT	LINFT	84	\$1,439.87	\$120,949.0
	2531.504	6" CONCRETE DRIVEWAY PAVEMENT	SQ YD	31	\$203.75	\$6,316.2
	2535.503	BITUMINOUS CURB	LINFT	161	\$23,10	\$3,719.1
	2563.601	TRAFFIC CONTROL	LUMP SUM	1	\$1,890.00	\$1,890.0
	2573,501	STABILIZED CONSTRUCTION EXIT	LUMP SUM	- 1	\$2,500.00	\$2,500.0
	2573,502	STORM DRAIN INLET PROTECTION	EACH	2	\$300.00	\$600.0
	2573.503	FLOTATION SILT CURTAIN TYPE MOVING WATER	LINFT	50	\$30.00	\$1,500.0
	2575.504	ROLLED EROSION PREVENTION CATEGORY 20	SQ YD	501	\$4.00	\$2,004.0
	2575.605	TURF ESTABLISHMENT	ACRE	0.2	\$15,000.00	\$3,000.0
		TOTAL ESTIMATED MNDOT CONSTRUCTION COST PARTICIPATION TOTAL ESTIMATED CITY CONSTRUCTION COST TOTAL ESTIMATED CONSTRUCTION COST				\$221,541.9 \$81,884.2 \$303,426.1

100% STATE

100% MUNICIPALITY



Office (763) 862-8000 Fax (763) 862-8042

Memorandum

Date:

March 28, 2024

To:

Mayor and Councilmembers

From:

David A. Krugler, City Engineer

Subject:

Meadow Park North of Constance Boulevard reconstruction

Introduction:

The Plans for the reconstruction of a portion of the streets within the Meadow Park North of Constance Boulevard residential subdivision are attached. Plans were directed to be prepared at the June 7, 2021 City Council meeting. The cost estimate when plans were ordered to be prepared in 2021 was \$843,695.

Discussion:

The Meadow Park subdivision North of Constance Boulevard, which was constructed in 1977, received a bituminous overlay in 1999 and seal coat was applied in 2008. is experiencing poor drainage. The street will be upgraded from bituminous curb to surmountable concrete curb and gutter along with the installation of catch basins. The project was reduced as directed by the City Council to perform a bituminous overlay for 164th Lane, Kenyon Street and Hasting Street. The construction cost estimate for the remaining reconstruction is \$1,013,791.31. The engineers estimate shows the cost of the tree removal already completed for the subdivision in 2022 and the bituminous overlays completed in 2023. Additional trees were needed to be removed as residents have replanted two and others were behind a fence that at the time of the tree removal was unknown if they were to be taken.

Recommendation:


Approve the Plans and authorize the advertisement for bids for the reconstruction of a portion of the streets within Meadow Park North of Constance Boulevard.

CONSTRUCTION COST ESTIMATE North Meadow Street Reconstruction: 163rd Lane & Isanti Street 3/27/2024

NUMBER ITEM DESCRIPTION 2021.501 MOBILIZATION I 2101.502 CLEARING I 2101.502 GRUBBING I 2104.502 REMOVE DRAINAGE STRUCTURE I 2104.502 REMOVE SIGN	UNIT LUMP SUM EACH EACH	QTY 1	PRICE \$73,000.00	TOTAL
2101.502 CLEARING 2101.502 GRUBBING 2104.502 REMOVE DRAINAGE STRUCTURE	EACH		\$73 OOO OOL	
2101.502 GRUBBING 2104.502 REMOVE DRAINAGE STRUCTURE		11		\$73,000.00
2104.502 REMOVE DRAINAGE STRUCTURE	EACH	4	\$300.00	\$1,200.00
		5	\$100.00	\$500.00
2104.502 REMOVE SIGN	EACH	2	\$900.00	\$1,800.00
	EACH	2	\$50.00	\$100.00
2104.502 SALVAGE MAILBOX AND SUPPORT	EACH	13	\$110.00	\$1,430.00
2104.503 SAWING CONCRETE PAVEMENT (FULL DEPTH) DRIVEWAY	LINFT	47.2	\$5.00	\$236.00
2104.503 SAWING BITUMINOUS PAVEMENT (FULL DEPTH) DRIVEWAY	LIN FT	176.8	\$3.00	\$530.40
2104.503 SAWING BITUMINOUS PAVEMENT (FULL DEPTH)	LINFT	199.0	\$3.00	\$597.00
2104.503 REMOVE METAL PIPE	LINFT	51	\$14.40	\$734.40
2104.503 SALVAGE CHAIN LINK FENCE	LIN FT	670	\$6.50	\$4,355.00
2104.504 REMOVE CONCRETE DRIVEWAY PAVEMENT	SQ YD	42.7	\$12.30	\$525,21
2104.504 REMOVE BITUMINOUS DRIVEWAY PAVEMENT	SQ YD	418.0	\$7.00	\$2,926.00
2106.507 EXCAVATION - COMMON	CUYD	1,466	\$26.50	\$38,849.00
2106.507 EXCAVATION - SUBGRADE	CUYD	3,231	\$25.00	\$80,775.00
2106.507 SELECT GRANULAR EMBANKMENT (CV)	CU YD	3,002	\$26.00	\$78,052.00
2106.507 COMMON EMBANKMENT (CV)	CUYD	1,256	\$10.00	\$12,560.00
2108.504 GEOTEXTILE FABRIC TYPE 5	SQ YD	4,381	\$3.80	\$16,647.80
2211.509 AGGREGATE BASE CLASS 5	TON	100	\$25.00	\$2,500.00
2211.604 AGGREGATE BASE (CV) CLASS 5 4.0" THICK-DRIVEWAY	SQ YD	703.3	\$6.50	\$4,571.45
2215.504 FULL DEPTH BITUMINOUS PAVEMENT RECLAMATION	SQ YD	4,440	\$6.00	\$26,640.00
2360.504 TYPE SP 9.5 WEARING COURSE MIXTURE (2,C) 2.0" THICK-DRIVEWAY	SQ YD	703.3	\$38.50	\$27,077.05
2360.509 TYPE SP 9.5 WEARING COURSE MIXTURE (2,C)	TON	329	\$133.00	\$43,757.00
2360.509 TYPE SP 12.5 WEARING COURSE MIXTURE (2,C)	TON	329	\$114.00	\$37,506.00
2501.502 24" GS PIPE APRON	EACH	1	\$1,163.00	\$1,163.00
2501.502 15" RC PIPE APRON	EACH	1	\$1,500.00	\$1,500.00
2501.602 TRASH GUARD FOR 15" CP PIPE APRON	EACH	1	\$757.00	\$757.00
2501.602 TRASH GUARD FOR 24" RC PIPE APRON	EACH	1	\$1,111.00	\$1,111.00
2503.503 24" CP PIPE SEWER (SMOOTH)	LIN FT	149	\$70.50	\$10,504.50
2503.503 12" RC PIPE SEWER DESIGN 3006 CLASS IV	LINFT	275	\$76.10	\$20,927.50
2503.503 15" RC PIPE SEWER DESIGN 3006 CLASS IV	LIN FT	464	\$83.40	\$38,697.60
2503.503 18" RC PIPE SEWER DESIGN 3006 CLASS IV	LINFT	672	\$89.80	\$60,345.60
2503.503 24" RC PIPE SEWER DESIGN 3006 CLASS IV	LINFT	275	\$120.00	\$33,000.00
2506.602 CONSTRUCT DRAINAGE STRUCTURE DESIGN SPECIAL-2X3	EACH	10	\$3,250.00	\$32,500.00
2506.602 CONSTRUCT DRAINAGE STRUCTURE DESIGN SPECIAL 1-48"	EACH	9	\$4,422.00	\$39,798.00
2506.602 CONSTRUCT DRAINAGE STRUCTURE DESIGN SPECIAL 2-60"	EACH	1	\$5,000.00	\$5,000.00
2506.602 CONSTRUCT DRAINAGE STRUCTURE DESIGN SPECIAL 3-72" SUMP	EACH	2	\$6,708.00	\$13,416.00
2506.602 CONSTRUCT DRAINAGE STRUCTURE DESIGN SPECIAL 4-60"	EACH	1	\$4,422.00	\$4,422.00
2506.602 CONSTRUCT DRAINAGE STRUCTURE DESIGN SPECIAL 5-72" SUMP	EACH	1	\$6,708.00	\$6,708.00
2511.504 GEOTEXTILE FILTER TYPE 4	SQ YD	34.2	\$4.70	\$160.74
2511.507 RANDOM RIPRAP CLASS III	CUYD	9.5	\$149.00	\$1,415.50
2531.503 CONCRETE CURB AND GUTTER DESIGN D312 (MODIFIED)	LIN FT	2,929	\$18.60	\$54,479.40
2531.504 6" CONCRETE DRIVEWAY PAVEMENT	SQ YD	41.1	\$123.00	\$5,055.30
2540.602 INSTALL MAILBOX WITH SUPPORT	EACH	13	\$275.00	\$3,575.00
	LUMP SUM	1	\$3,000.00	\$3,000.00
	LUMP SUM	1	\$3,000.00	\$3,000.00
2573.502 STORM DRAIN INLET PROTECTION	EACH	24	\$180.00	\$4,320.00
2573.502 CULVERT END CONTROLS	EACH	2	\$442.00	\$884.00
2573.503 SILT FENCE, TYPE MS	LIN FT	268	\$2.70	\$723.60
2575.605 TURF ESTABLISHMENT (25-131 SEEDING MIX)	ACRE	1.1	\$7,000.00	\$7,700.00

TOTAL ESTIMATED CONSTRUCTION COST
PROJECT DEVELOPMENT, CONST ENGINEERING, AND INSPECTION (25%)
SUBTOTAL
TREE REMOVAL (RIVARD CONTRACTING)
OVERLAY 164TH LANE, KEYNON STREET, HASTINGS STREET
TOTAL PROJECT COST

\$811,033.05 \$202,758.26 \$1,013,791.31 \$22,380.00 \$106,745.00 \$1,142,916.31



SHEET NO.

APPROVED BY

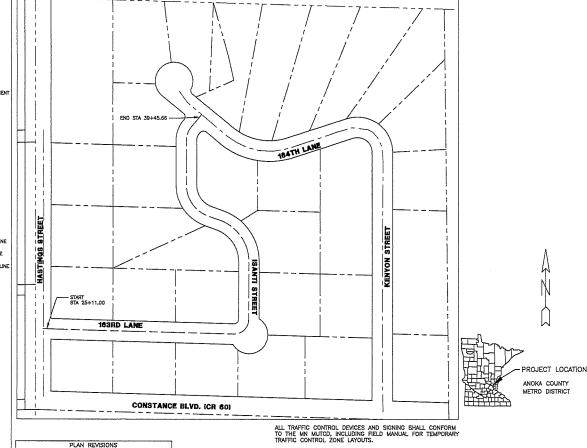
0 50 100

MINNESOTA DEPARTMENT OF TRANSPORTATION

City of Ham Lake, Minnesota

CONSTRUCTION PLAN FOR GRADING, AGGREGATE BASE, PLANT MIXED BITUMINOUS SURFACE, STORM DRAINS. AND CONCRETE CURB

LOCATED ON 163RD LANE FROM HASTINGS STREET TO ISANTI STREET AND ISANTI STREET FROM 163RD LANE TO 164TH LANE.



THE SUBSURFACE UTILITY INFORMATION IN THIS PLAN IS UTILITY QUALITY LEVEL D. THIS UTILITY QUALITY LEVEL WAS DETERMINED ACCORDING TO THE GUIDELINES OF CI/ASCE 38-222, ENTITLE WAS DETERMINED ACCORDING TO THE GUIDELINES FOR INVESTIGATING AND

THE UTILITIES SHOWN ARE BASED UPON THE BEST INFORMATION AVAILABLE AND MAY NOT REFLECT THE ACTUAL EFFECTS ON THE UTILITIES BY CONSTRUCTION. ACTUAL DETERMINATIONS WILL BE MADE IN THE FIELD DURING CONSTRUCTION.

DOCUMENTING EXISTING UTILITIES."

GOVERNING SPECIFICATIONS

THE 2020 EDITION OF THE MINNESOTA DEPARTMENT OF TRANSPORTATION "STANDARD SPECIFICATIONS FOR CONSTRUCTION".

ALL TRAFFIC CONTROL DEVICES AND SIGNING SHALL CONFORM TO THE 2022 MINUTCD, INCLUDING FIELD MANUAL FOR TEMPORARY TRAFFIC CONTROL ZONE LAYOUTS.

INDEX

SHEET NO.	DESCRIPTION
1	TITLE SHEET -
2	STATEMENT OF ESTIMATED QUANTITIES
3-4	EARTHWORK SUMMARY AND TABULATIONS
5-6	DETAILS
7-10	TEMPORARY SEDIMENT CONTROL
11	INTERSECTION DETAILS
12-13	REMOVAL PLAN
14-15	PLAN AND PROFILE
16-17	STORM DETAILS
18-19	STORMWATER POLLUTION PREVENTION PLAN
20-24	CROSS SECTIONS

ALL APPLICABLE FEDERAL, STATE AND LOCAL LAWS AND ORDINANCES WILL BE COMPLIED WITH IN THE CONSTRUCTION OF THIS PROJECT.

THIS PLAN CONTAINS 24 SHEETS

I HEREBY CERTIFY THAT THIS PLAN WAS PREPARED BY ME OR UNDER MY DIRECT SUPERVISION AND THAT I AM A DULY LICENSED PROFESSIONAL ENGINEER UNDER THE LAWS OF THE STATE OF MINNESOTA.

APPROVED. Dare Krughe DATE: 03/28/24

RFC ENGINEERING, INC. Consulting Engineers

13635 Johnson Street NE Ham Lake, MN 55304 Telephone 763-862-8000 Fax 763-862-8042

JOB NO. 2103 FILE: 36-2-150 SHEET NO. 1 OF 24 SHEETS

			ST	FATEMENT OF ESTIMATED QUANTITIES		
TAB	SHEET	NOTES	пем но.	ITEM	UNIT	ENTIRE PROJECT
,,,,,	0.1027	110120			O.C.	ESTIMATED QUANTITIES
			2021.501	MODELIZATION	LUMP SUM	1
AG .	3		2101.502	CLEARING	EACH	4
AG.	3		2101.502	CRUBBING	EACH	5
AC .	3		2104,502	REMOVE DRAINAGE STRUCTURE	EACH	2
	3		2104.502	REMOVE SION	EACH	2
AD.	3		2104.502	SALYAGE MALBOX AND SUPPORT	EACH	13
BA BA	4	11	2104.503	SAWING CONCRETE PAVEMENT (FULL, DEPTH) DRIVEWAY	UN FT	47.2
AE.	3	8, P	2104,503	SAWING BITURINOUS PAYEMENT (FULL DEPTH) DRIVENAY	LIN FT	176.6
AB	3	a. v		SAMING BITUBLINGUS PAVEMENT (FULL DEPTH)	LIN FT	199
AF.	3		2104,503	REMOVE METAL PIPE SALVAGE CHAIN LINK FENCE	LIN FT	51
	4	11	2104.504	REMOVE CONCRETE DRIVENAY PAVEMENT	UN FT SQ YD	670 42.7
84	+	11	2104.504	REMOVE BITUMINOUS DRIVENAY PAVEMENT	50 YD	42.7
Ai Ai	3	4, 5	2108,507	EXCAVATION — COMMON	OU YD	1 408
- A	3	4, 5	2106.507	EXCAVATION - SUBGRADE	CU YD	3 231
N N	3	4, 5	2108.507	SELECT GRANGLAR EMBANKMENT (CV)	QI YD	3 002
Ä	3	4, 5	2106,507	COMMON EXBANGUENT (CV)	CU YD	1 256
BK	4	1,5	2108.504	GEOTEXTILE FABRIC TYPE 5	SQ 10	4 361
A	3	 	2211,509	ACCRECATE BASE CLASS &	TON	100
BA	4	11	2211,604	AGGREGATE BASE (CV) CLASS 5 4.0" THICK-DRIVENAY	מין ביב	703.3
AH	3	8, 9	ZZ15.504	FULL DEPTH BITUMHOUS PAYEMENT RECLANATION	20 YD	4 440
BA		11	2360,504	TYPE SP 9.5 WEARING COURSE MIXTURE (Z.C) 2.0" THICK-DRIVENAY	50 YD	703.3
8C	4	12	2360.509	TYPE SP 9.5 WEARING COURSE MOTURE (2,C)	TON	329
86	4	12	2360.509	TYPE SP 12.5 WEARING COURSE NOTURE (2.C)	TON	329
	18-17	1, 5	2501,502	24" CS PIPE APRON	EACH	1
	16-17	1, 5	2501,502	15" RC PIPE APRON	EACH	1
	16-17	1, 5	2501.802	TRASH CLARG FOR 15" CP PIPE APRON	EACH	1
	15-17	1, 5	2501.802	TRASH CUARD FOR 24" RC PIPE APRON	EACH	1
	15-17	1, 5	2503,503	24" CP PIPE SEWER (SMOOTH)	UN FT	149
	16-17	1, 5	2503.503	12" RC PIPE SEWER DESIGN 3008 CLASS IV	UN FT	278
	1617	1, 5	2503.503	15" RC PIPE SEWER DESIGN 3008 CLASS IV	LIN FT	454
	1817	1, 5	2503,503	18" RC PIPE SEWER DESICH 3006 CLASS IV	UN FT	672
	10-17	1, 5	2503.503	24" RC PIPE SEWER DESIGN 3006 CLASS IV	UN FT	275
	15-17	Z. 5	2508.502	CONSTRUCT DRANAGE STRUCTURE DESIGN SPECIAL—ZX3	EACH	10
	1017	2, 5	2506.602	CONSTRUCT DRANAGE STRUCTURE DESIGN SPECIAL 1—48"	EACH	D
ļ	18-17	2, 5	2508.502	CONSTRUCT DRAMAGE STRUCTURE DESIGN SPECIAL 2-60"	EACH	1
	18-17	2,5	2508,602	CONSTRUCT DRAMAGE STRUCTURE DESIGN SPECIAL 3-72" SUMP	EACH	2
	16-17	2, 5	2506.602	CONSTRUCT DRUMAGE STRUCTURE DESIGN SPECIAL 4—60"	EACH	. 1
	18-17	2.5	2505.502	CONSTRUCT DRAMADE STRUCTURE DESIGN SPECIAL 6-72" SUAIP	EACH	11
BU	4	ļ	2511.504	GEOTEXTILE FILTER TYPE 4	SQ YD	34.2
81	4		2511.507	RANDOM RIPRAP CLASS III	CU YD	9,5
90	4		2531.503	CONCRETE CURB AND CUTTER DESIGN 03:2 (MODIFIED)	LIN FT	2 929
BA	4	11	2531.504	6" CONCRETE DRIVEWAY PAVEMENT	50 10	41.1
BE	1		2540.502	INSTALL MALBOX WITH SUPPORT	EACH	13
			2563.601	TRAFFIC CONTROL	LUMP SUM	
	15-19	2	2573.501	STABILIZED CONSTRUCTION DUT	LUMP SUM	1
BF	4,15-19	P	2573.502	STORM DRAIN INLET PROTECTION	EACH	24
BH	4,18-19	P	2573.502	CULVERT END CONTROLS	EACH	2
BG	4,18-19		2573,503	SILT FENCE, TYPE MS	LIN FT	268
L	4,15-19	3	2575.605	TURF ESTABLISHMENT (25-131 SEEDING MD)	ACRE	1.1

NOTES:

1. SSECT GRANUAR BORROW, STRUCTURAL EXCAVATION, AND GRANUAR BACKFILL FOR STORM PIPES ARE NODDINAL NODDINAL NEW PROPERTY OF CATCH BUSINS AND MANHOLES ARE INCIDENTAL.

3. ALL DISTURBED AREAS DETERMINED NOT TO BE PIWED, ADDRECATE SURFACE CONCRETE SURFACE OR RIFFAMPED SHALL HAVE NOESD THOSE, DETERMINED THE 2, MULD HATEBUL, AND SEED MINTURE NO. SPECIAL PROPERTY OF THE SHALL HAVE NOTED HATEBUL, AND SEED MINTURE NO. SPECIAL PROPERTY OF THE SHALL HAVE NOTED HATEBUL, AND SEED MINTURE, WATER TYPE 2 FERTILIZER, AND MILCOL HAR REIGIDENTAL. SOIL TESTING TO DETERMINE FERTILIZER MINTURE RATIO AND RATE OF APPLICATION IS NOODDITAL.

1. MATEBUL, FOUND IN THE SUBCUTS THAT IS UNSUITABLE FOR FILL IN THE ROADBED SHALL BE REMOVED

5. THE CONTRACTOR SHALL NOT DISTURB AREAS OUTSIDE THE CONSTRUCTION LIMITS.

1. SIGNS INCLIDE FOSTS.

2. ASPERIE DEPTH OF ENSITING BITUMHOUSE PRIMEDHY IS 4.5°.

3. AVERMED EPTH OF DISSTING BITUMHOUSE MAYERIAL IS 3.6°.

3. AVERAGE DEPTH OF DISSTING BITUMHOUSE MAYERIAL IS 3.6°.

3. AVERAGE DEPTH OF DISSTING BITUMHOUSE MAYERIAL IS 4.5°.

3. MATEBULE DEPTH OF DISSTING BITUMHOUS PREMEDT IS 4.5°.

3. AVERAGE DEPTH OF DISSTING BITUMHOUS PREMEDT IS 4.5°.

3. AVERAGE DEPTH OF DISSTING BITUMHOUS PREMEDT IS 4.5°.

3. BITUMHOUS MATERIAL FOR TRACK COAT SHALL BE INCIDENTAL.

PLATE NO.	STANDARD PLATES - RFC ENGINEERING (IN THE PLANS)
RFC-355A	D312M CONCRETE CURB AND GUTTER
RFC-363A3	PRIVATE DRIVEWAY/FIELD ENTRANCE
RFC-365C5	TYPICAL FLOATING ROAD SECTION - EXISTING ROAD CONSTRUCTION
RFC-366E17	TYPICAL STREET SECTION
RFC-380A	CURB END
RFC-459B	RECTANGULAR CATCH BASIN
RFC-463	FABRIC AROUND CATCH BASIN
RFC~465A1	RECTANGULAR INLET FOR ROUND MANHOLE
RFC-465A3	RECTANGULAR INLET FOR ROUND MANHOLE - VARIABLE SUMP
RFC-465C	ROUND MANHOLE
RFC-465C5	ROUND MANHOLE - VARIABLE SUMP
RFC-4889	RCP TRASH GUARD
RFC-466C	CPP TRASH GUARD
RFC854	STORM DRAIN BEDDING FOR RIGID AND FLEXIBLE PIPE *MNDOT DETAIL
RFC-857	SILT FENCE AT FES

SEED MIX 25—131: COMMERCIAL TURF MULCH TYPE 1 PLANT ARPLL 1ST — JUNE 1ST FOR SPRING PLANTING OR JULY 20TH — SEPTEMBER 20TH FOR FALL PLANTING

BASIS FOR ESTIMATED QUANTITIES

ACGREGATE BASE 105 LBS/S.Y./INCH 110 LBS/S.Y./INCH 110 LBS/S.Y./INCH 0.05 GAL/S.Y. TYPE I MULCH 2 TONS/ACRE

THE FOLLOWING STANDARD PLATES, APPROVED BY THE FEDERAL HIGHWAY ADMINISTRATION. SHALL APPLY

PLATE NO.	MnDOT STANDARD PLATES
30004	REINFORCED CONCRETE PIPE (6 SHEETS)
3008H	GASKET JOINT FOR R.C. PIPE (2 SHEETS)
3129A	METAL AFRON FOR CORRUGATED POLYETHTLENE PIPE
31340	RIPRAP AT CSP OUTLETS
31450	CONCRETE PUPE OR PRECAST BOX CULVERT TIES
7100H	CONCRETE CURB & GUTTER
8000K	TEMPORARY CHANNELIZERS (3 SHEETS)
935QC	MALBOX SUPPORT SWING-AWAY TYPE (3 SHEETS)



CENTURYLINK (763) 712-5017 CENTERPOINT ENERGY (763) 323-2780 COMCAST (952) 607-4078 CONNEXUS ENERGY (763) 323-4268 GREAT RIVERS ENERGY (763) 445-5984

I HEREBY CERTIFY THAT THIS PLAN WAS PRIEPARED BY HE OR UNDER MY DIRECT SUPERVISION AND THAT I AM A DULY REGISTERED PROFESSIONAL DIVINE BOUNDER HE LYNN OF THE STAY OF HEAVY OF THE STAY OF REVISION HISTORY DATE

RFC ENGINEERING, INC. **Consulting Engineers**

13635 Johnson Street Harn Lake, MN 55304 Telephone 763-862-8000 Fox 763-862-8042

HAM LAKE IMPROVMENT PROJECT 2103 MEADOW PARK RECONSTRUCTION 163RD LANE AND ISANTI STREET DWG: 2103 QTY DATE: 03/28/24 JOB NUMBER: 2103 STATEMENT OF ESTIMATED QUANTITIES SHEET: 2 OF 24 AND STANDARD PLATES

LDZ CHECKED BY: FILE: 36-2-161

F	REMOVE S	IGN F	PANELS	TYPE	С	AA			
STATION	STATION LOCATION TYPE SIGN NO. POST CODE NO. PANEL LEGEND								
31+40	163RD LN LT	REMOVE	C-20	5)NGLE	D3-1	STREET			
39+23	isanti st. – rt	REMOVE	C-20	SINGLE	03-1	STREET			
			TOTAL	2					

	AB		
STATION	LOCATION	TYPE	LENGTH (UN FT)
33+45	ISANTI ST ACROSS	CMP	30
33+45	ISANTI ST RT	CMP	21
TOTAL			51

REMOVE	REMOVE STRUCTURE				
STATION	LOCATION	QUANTITY			
33+45	ISANTI ST ACROSS	2			
TOTAL		2			

SALVAGE	MAILBOX SUPPORT	AD
STATION	LOCATION	TYPE
22+59	163RD LN LT	DOUBLE
25+02	163RD LN LT	DOUBLE
29+31	163RD LN. — LT	SINGLE
30+52	163RD LN LT	SINGLE
31+99	isanti st lt	DOUBLE
34+43	ISANTI ST LT	DOUBLE
36+33	isanti st Lt	SINGLE
37+68	isanti st. — lit	DOUBLE
TOTAL		13

SAWCUT BIT	UMINOUS PAVEMENT	AE
STATION	LOCATION	LIN FT
25+11	163RD LN ROADWAY	101
39+46	ISANTI ST ROADWAY	98
TOTAL		198


SALVAGE CH	HAIN LINK FENCE	AF
STÁTION	LOCATION	LIN FT
33+89 TO 34+44	ISANTI ST RT	59
34+91 TO 37+00	ISANTI ST RT	208
37+28 TO 39+31	ISANTI ST RT	201
39+31 TD 49+23	164TH LN RT	202
TOTAL .		670

	TREE REMOVAL		AG
STATION	LOCATION	CLEARING (EACH)	GRUBBING (EACH)
25+74	163RD EN LT	1	1 .
31+19	163RD LN LT	۰	1
36+27	ISANTI ST RT	3	3
TOTAL		4	5

RECLAIM BITU	JMINOUS PAVEMENT	AH
STATION	LOCATION	SQ YD
25+11 TO 31+50	145TH AVE ROADWAY	1,993
31+50 TO 39+46	ISANTI ST ROADWAY	
TOTAL		4,440

NOTES

- TOP OF GRADING SUBGRADE IS DEFINED AS THE BOTTOM OF THE CLASS 5 AGGREGATE BASE.
- BITUMINOUS AND CONCRETE DISTURBED BY CONSTRUCTION SHALL BECOME THE PROPERTY OF THE CONTROLOR AND SHALL BE DISPOSED OF OFFSITE IN ACCORDANCE WITH MINDOT SPEC, 2104-3C3.
- COMPACTION OF ALL GRADING AND BASE ITEMS SHALL BE BY THE "QUALITY COMPACTION METHOD".
- Use tack coat between all bituminous layers and between bituminous and concrete curb and gutter.
- STRIP ALL TOPSOIL AREAS TO BE DISTURBED BY CONSTRUCTION AND REUSE TOPSOIL OR USE AS FILL OUTSIDE OF ROAD CORE.
- WHENEVER THE WORD "INCIDENTAL" IS USED IN THIS PLAN, IT SHALL MEAN THIS WORK SHALL BE INCIDENTAL FOR WHICH NO DIRECT COMPENSATION WILL BE MADE.
- 7. STATIONING FOR LOCATION OF EXISTING AND NEW SIGNS IS APPROXIMATE.





UTILITIES: CENTURYILINK (763) 712–5017
CENTERPOINT ENERGY (763) 323–2760
COMCAST (952) 607–4078
CONNEXUS ENERGY (763) 323–4268
CREAT RIVERS ENERGY (763) 343–5984

DATE REVISION HISTORY HEFERY CHEMP THAT THE FLAU MAY DISTRIBUTED BY A CREW THAT THE FLAU MAY DISTRIBUTED BY A CREW THAT I MAY A DULY RESTRIBED PROPESSIONAL DISTRIBUTED BY A CREW THE VANS OF THE DATE OF THE CREW THAT I MAY DISTRIBUTED BY A CREW THE VANS OF THE DATE OF THE CREW THAT I MAY DISTRIBUTED BY A CREW THE VANS OF THE DATE OF THE CREW THAT I MAY DISTRIBUTED BY A CREW THAT I MAY DISTRIBUT

RFC ENGINEERING, INC.
Consulting Engineers

13635 Johnson Street Ham Lake, MN 55304 Telephone 763-862-8000 Fax 763-862-8042 HAM LAKE IMPROVMENT PROJECT 2103
MEADOW PARK RECONSTRUCTION
163RD LANE AND ISANTI STREET
EARTHWORK SUMMARY AND TABULATIONS

CHECKED BY:

DWG: 2103 TAB 1
DATE: 03/28/24
JOB NUMBER: 2103
SHEET: 3 OF 24
FILE: 36-2-162

RESIDENTIAL DRIVEWAYS								ВА
STATION LOCATION		REMO		SAWCUT (LF.)		PLACE (S		i.Y.)
		CONC	вп	CONC	вп	CONC	віт	CL5
25+23	RT.		30.0		14.6		31.9	31.9
26+88	LT.	19.1		20,0		18.2		
27+83	LT.		21.5		14.5		22.2	22.2
27+90	RT.		22.3		18.0		24.2	24.2
29+60	RT.		27.5		10.9		29,6	29,6
30+72	LT.	23.6		27.2		22.9		
31+35	RT.		60.3		24.3		245.8	245.8
31+65	RT.		55.9		16.0		150.3	150.3
34+83	LT.		34.4		14.8		35.1	35.1
34+83	RT.		39.1		14.8		39.7	39,7
36+21	LT.		63.4		16,7	!	62.0	62.0
37+12	RT.		25,1		15,9		27.2	27,2
37+56	LT.		35,5		18.3		35.3	35.3
TOTAL		42.7	418.0	47.2	176.8	41.1	703.3	703.3

TYPE SP 12.5 BITUMINOUS WEARING COURSE MIXTURE (SPWEB240C)				
STATION TO STATION				
25+11 TO 31+50	163RD LANE - ROADWAY	14,412.46	146	
31+50 TO 39+46	ISANTI STREET - ROADWAY	18,150.43	183	
TOTAL		329		

TYPE SP 9.5 BITUMINOUS WEARING COURSE MIXTURE (SPWEA240C)					
STATION TO LOCATION SQ. FT. (1.5 IN)					
25+11 TO 31+50	14,412.46	145			
31+50 TO 39+46	ISANTI STREET ROADWAY	18,150,43	183		
TOTAL					

CONCRI GUTTER M	BD			
STATION TO STATION				
25+11 TO 31+50	163RD LN R	656		
25+11 TO 31+50	25+11 TO 31+50 163RD LN L			
31+50 TO 39+46 ISANTI ST R		819		
31+50 TO 39+46 ISANTI ST L		814		
TOTAL		2,929		

MAILBOX SUPPORT (SWING-AWAY TYPE)				
STATION	LOCATION	TYPE		
22+69	163RD LN, LT	DOUBLE		
28+02	163RD LN LT	DOUBLE		
29+31	163RD LN LT	SINGLE		
30+52	163RD LN LT	SINGLE		
31+99	isanti st. — lt	DOUBLE		
34+43	isanti st. – Lt	DOUBLE		
36+33	isanti st. — Lt	SINGLE		
37+68	isanti st lit	DOUBLE		
TOTAL		13		

STO INLET	BF	
STATION	LOCATION	QUANTITY
25+21	163RD LN LT	1
25+23	163RD LN RT	1
25+97	163RD LN BOTH	2
28+22	163RD LN BOTH	2
29+23	163RD LN BOTH	2
30+27	163RD LN BOTH	2
31+43	163RD LN BOTH	2
32+59	ISANTI ST BOTH	2
33+36	ISANTI ST LT	1
35+09	ISANTI ST BOTH	2
36+40	ISANTI ST BOTH	2
37+22	isanti st Lit	1
39+34	ISANTI ST BOTH	2
48+28	164TH LN BOTH	2
TOTAL		24

SILT	BG	
STATION TO STATION	LOCATION	LIN. FT.
32+17 TO 34+00	ISANTI ST RT	193
33+00 TO 33+69	isanti St Rt	75
TOTAL		258

CULV	вн	
STATION	QUANTITY	
33+37	ISANTI ST RT	1
33+37	isanti st Lt	1
TOTAL		2

RIPRAF	CLASS 3	BI
STATION	LOCATION	CU. YD.
33+37	ISANTI ST RT	9.5
TOTAL		9.5

GEOTEX	BJ
STATION	\$Q. YD.
33+37	34.2
TOTAL.	34.2

GEOTEX T	вк					
STATION	LOCATION	SQ. YD.				
25+11 TO 31+50	183RD LN.	3,072				
31+50 TO 34+00	isanti st.	1,108				
TOTAL		4,181				

- NOTES:

 1. TOP OF GRADING SUBGRADE IS DEFINED AS THE BOTTON OF THE CLASS 5
 AGGREGATE BASE.

 2. BITUMINOUS AND CONCRETE DISTURBED BY CONSTRUCTION SHALL BECOME THE PROPERTY
 OF THE CONTRACTOR AND SHALL BE DISPOSED OF OFFSITE IN ACCORDANCE WITH MIDDOT
 SEC. 2104.3CS.
 - SPEC. 2104.3C3.
 COMPACTION OF ALL GRADING AND BASE MEMS SHALL BE BY THE "QUALITY COMPACTION METHOD".
- COMPACTION METHOD".

 4. USE TACK COAT BETWEEN ALL BITUMINOUS LAYERS AND BETWEEN BITUMINOUS AND CONCRETE CURB AND GUTTER.

 5. STRIP ALL TOPSOIL AREAS TO BE DISTURBED BY CONSTRUCTION AND REUSE TOPSOIL OR USE AS FILL OUTSIDE OF ROAD CORE.

 6. WHENEVER THE WORD TOMOEDITAL' IS USED IN THIS PLAN, IT SHALL MEAN THIS WORK SHALL BE INCIDENTAL FOR WHICH NO DIRECT COMPENSATION WILL BE MADE.

 7. STATIONING FOR LUCATION OF EMSTING AND NEW SIGNS IS APPROXIMATE.

 8. SIGN AND POST INSTALLED BY CITHERS

SF
CUPHAN/CT STATA
CALL STATE
800-252-1166 651-454-0002
000-202-1100 001-404-0002

CENTURYLINK (763) 712—5017 CENTERPOINT ENERCY (763) 323—2760 COMCAST (922) 607—4078 CONNEXUS ENERCY (763) 323—4256 GREAT RIVERS ENERCY (763) 445—5984 UTILITIES;

I HEREBY CERTIFY THAT THIS PLAN WAS DREPARED BY ME OR UNDER MY DRECT SUPERMISON AND THAT I MA A DULY REDISTRED PROFESSIONAL DISCHER UNDER THE UNDE DATE REVISION HISTORY

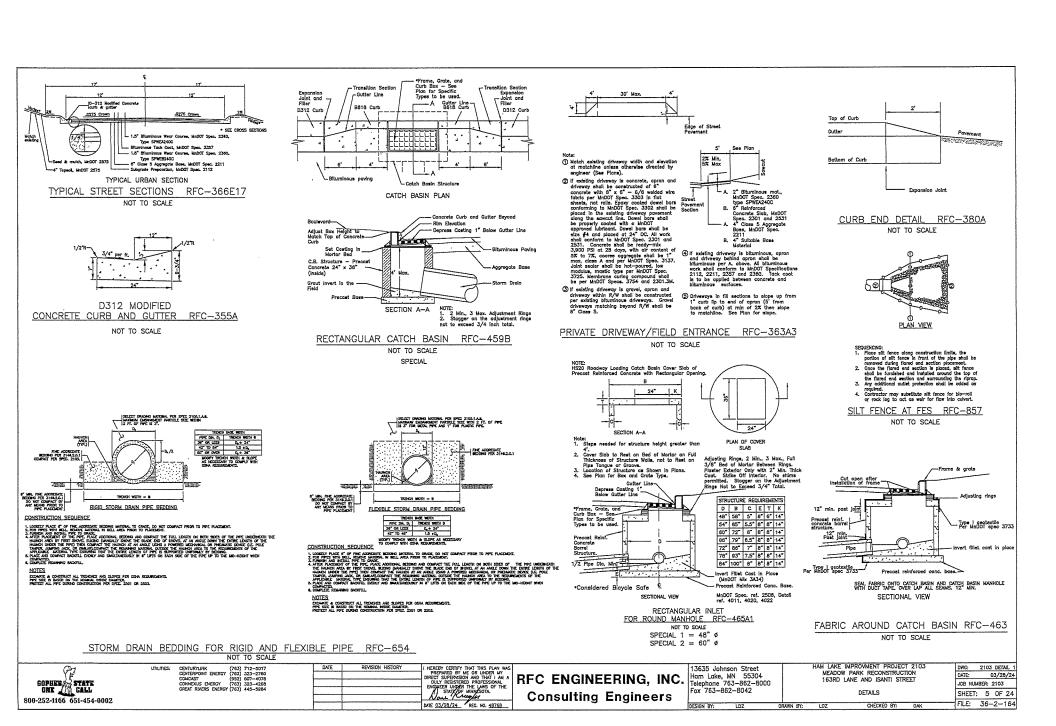
RFC ENGINEERING, INC. **Consulting Engineers**

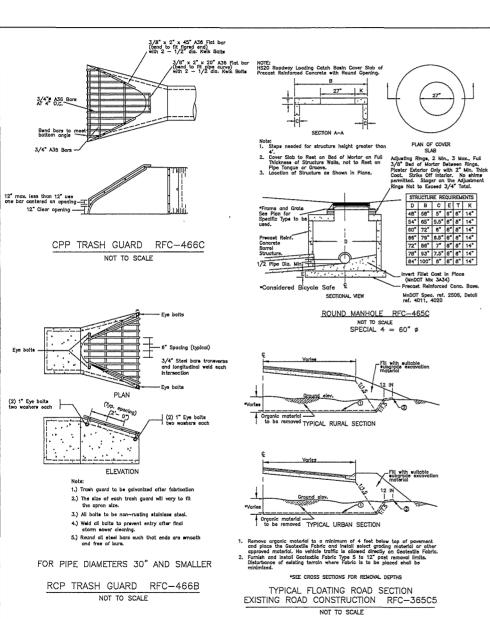
13635 Johnson Street Hom Lake, MN 55304 Telephone 763-862-8000 Fax 763-862-8042

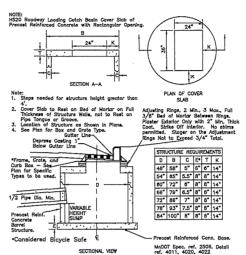
HAM LAKE IMPROVMENT PROJECT 2103 MEADOW PARK RECONSTRUCTION 163RD LANE AND ISANTI STREET EARTHWORK SUMMARY AND TABULATIONS

CHECKED BY: DAK

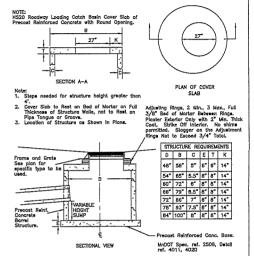
2103 TAB 2 DATE: 03/28/24 JOB NUMBER: 2103 SHEET: 4 OF 24 FILE: 36-2-163








RECTANGULAR INLET
FOR ROUND MANHOLE RFC-455A3
NOT TO SCALE
SPECIAL 3 = 72° Ø

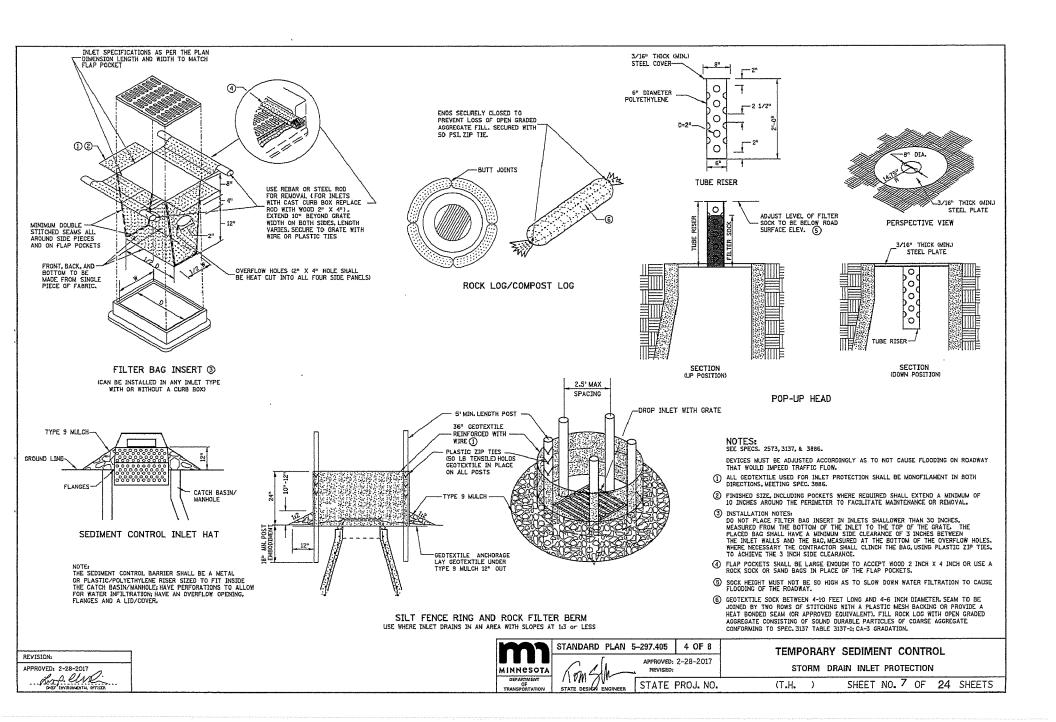


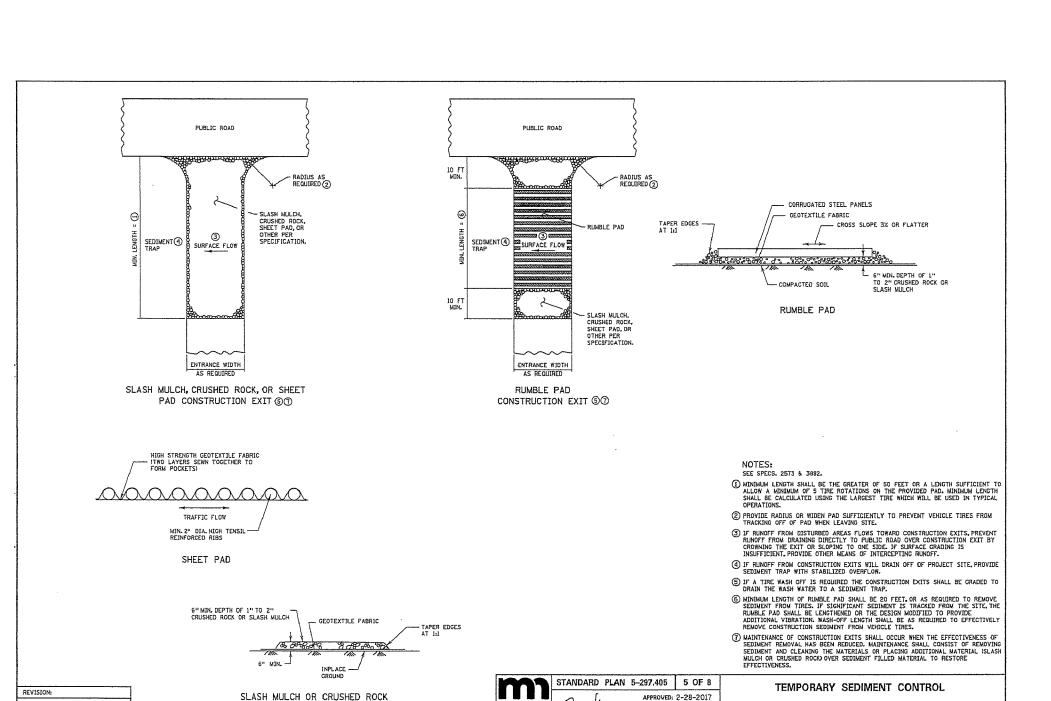
ROUND MANHOLE - VARIABLE SUMP RFC-465C5
NOT TO SCALE
SPECIAL 5 = 72" Ø



RFC ENGINEERING, INC. Tell Tolling Engineers

3635 Johnson Street			E IMPROVMENT PROJECT			2103 DETAIL
am Lake, MN 55304			LANE AND ISANTI STRE		DATE:	03/28/2
elephone 763-862-8000 2x 763-862-8042	- 1	1				DER: 2103
18 703-002-0042	1		DETAILS		SHEET:	6 OF 24
SICN DV. 1D7	DDANNI DV:	107	CHECKED BY:	DAY	FILE:	36-2-16





APPROVED: 2-28-2017

CHIEF ENVIRONMENTAL OFFICER

STABILIZED CONSTRUCTION EXIT

SHEET NO. 8 OF 24 SHEETS

(T.H.)

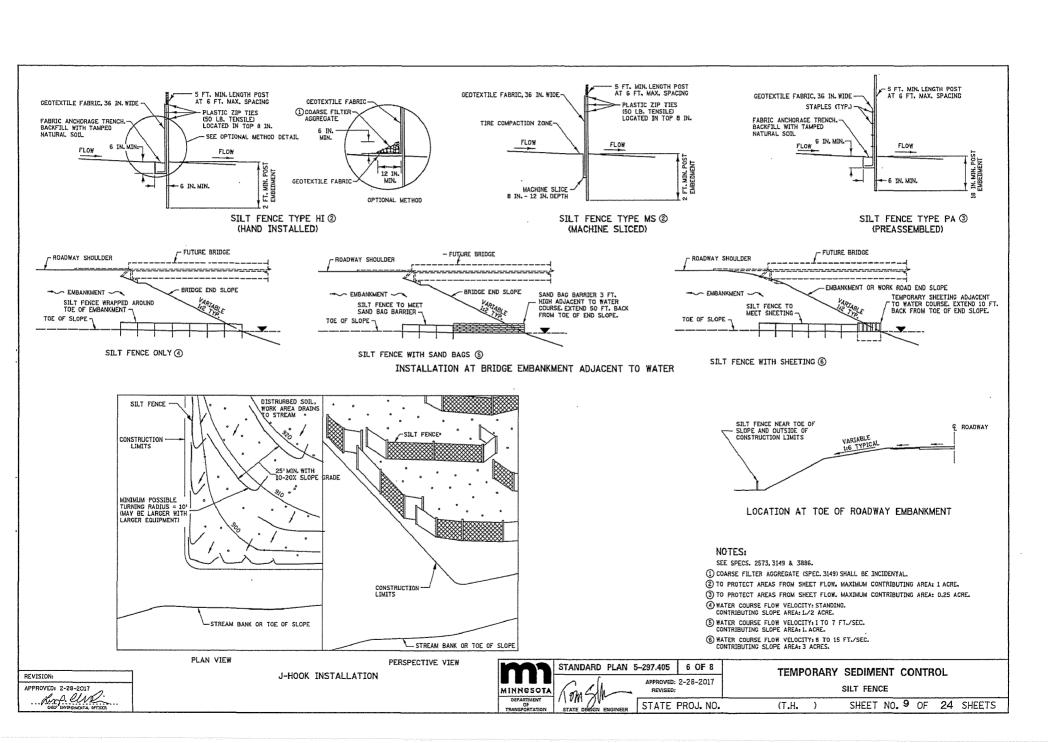
REVISED:

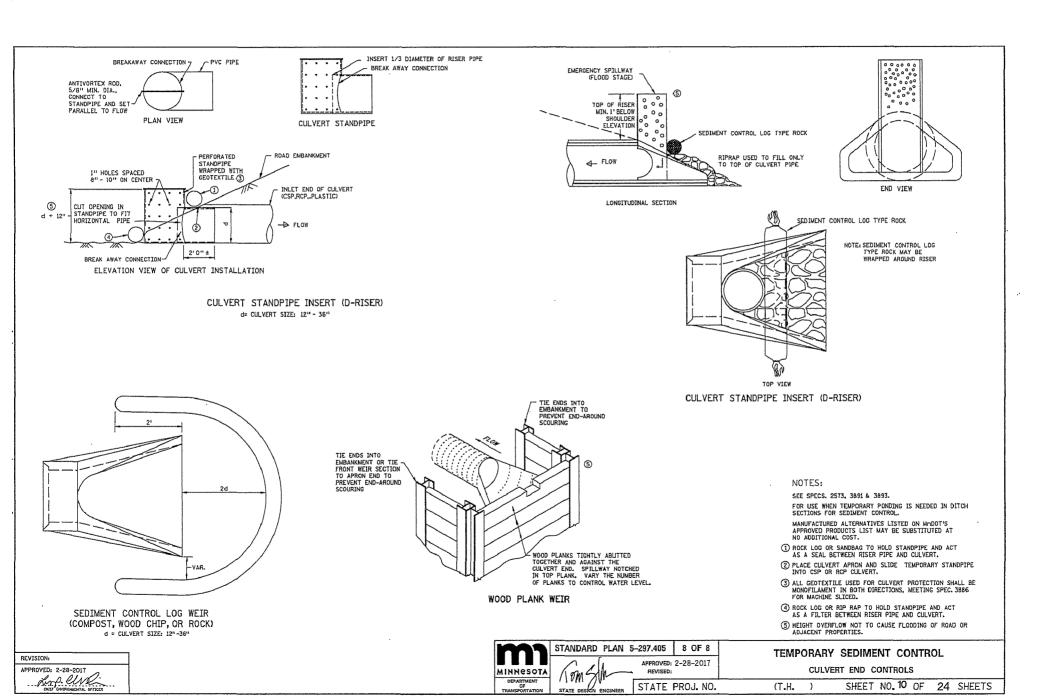
STATE PROJ. NO.

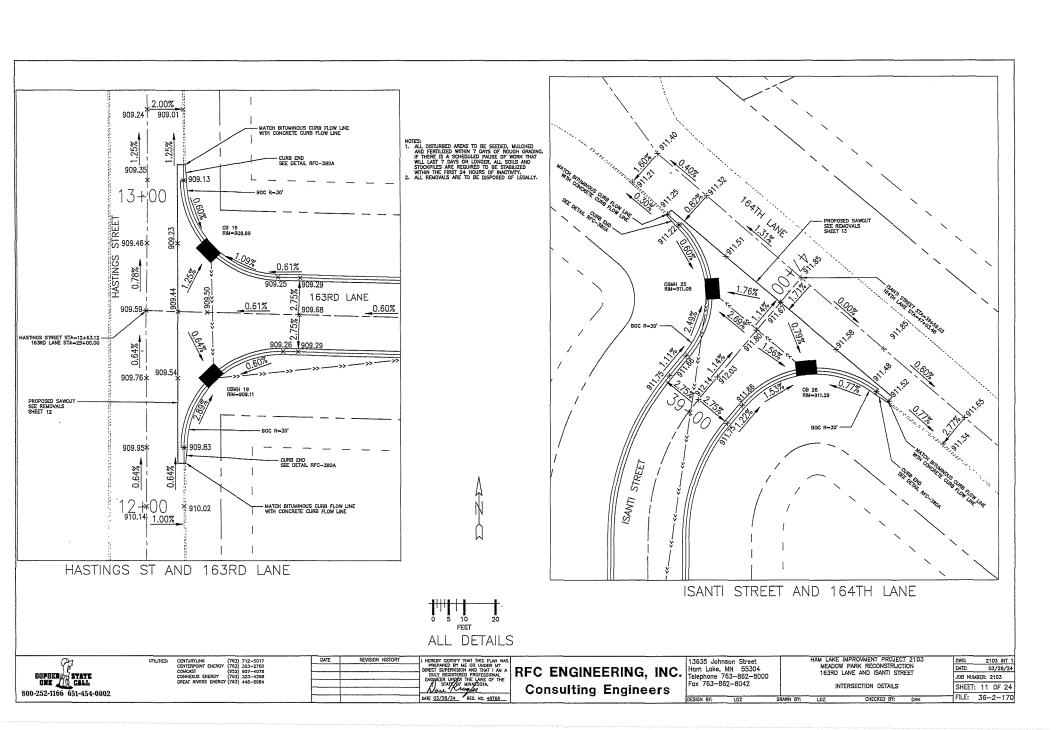
(1 0M

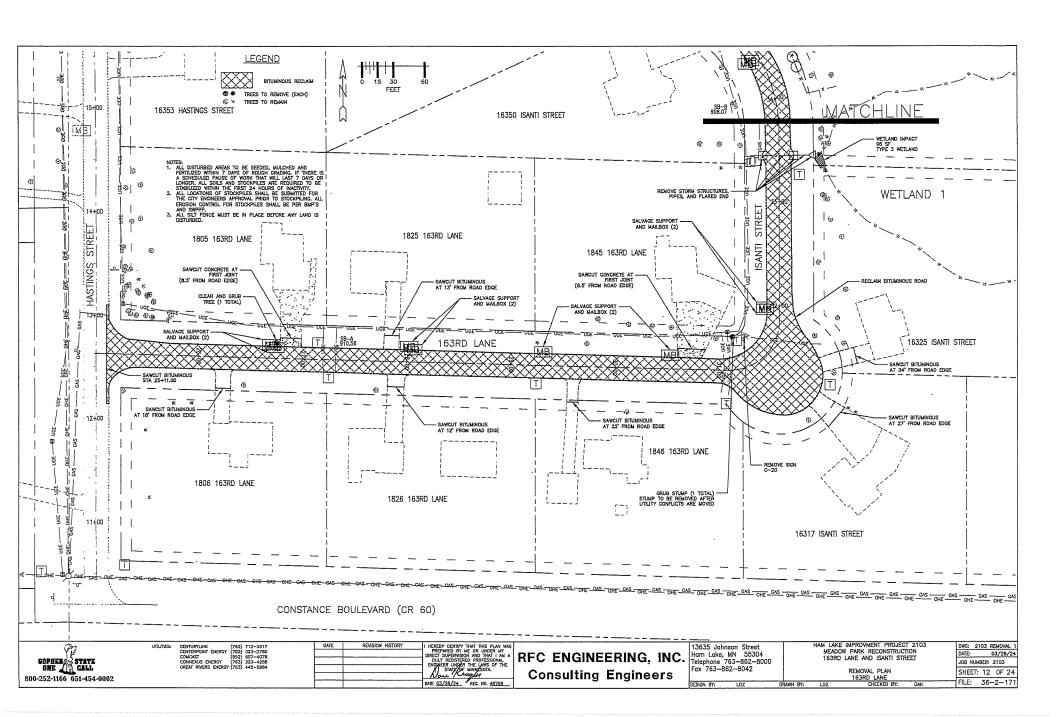
STATE DES

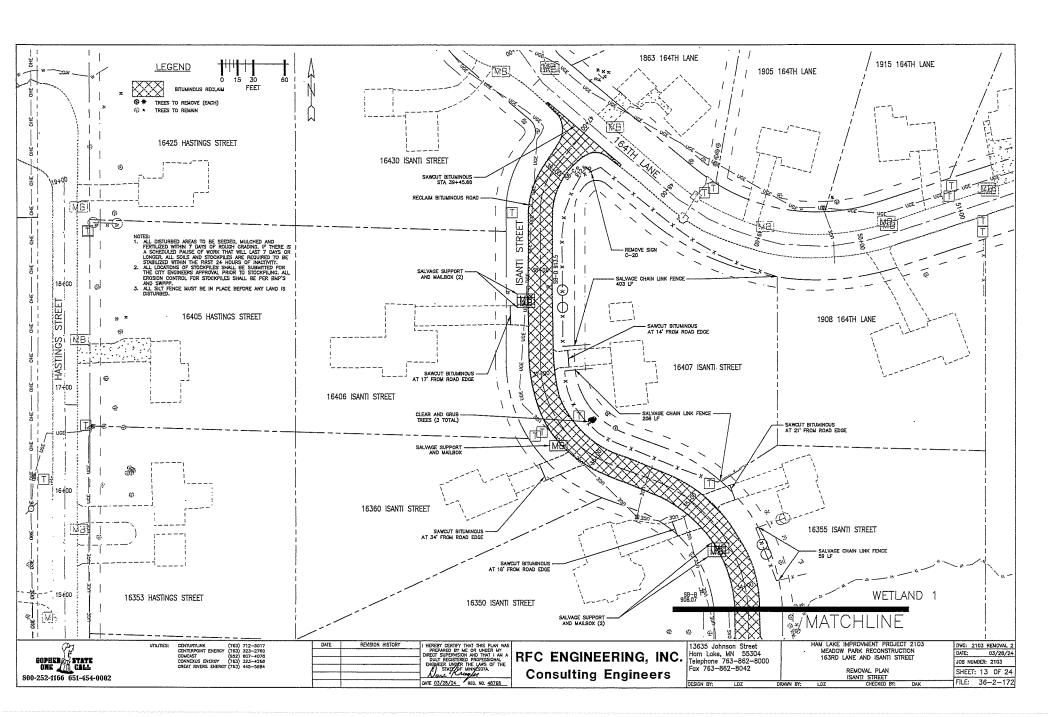
DEPARTMENT

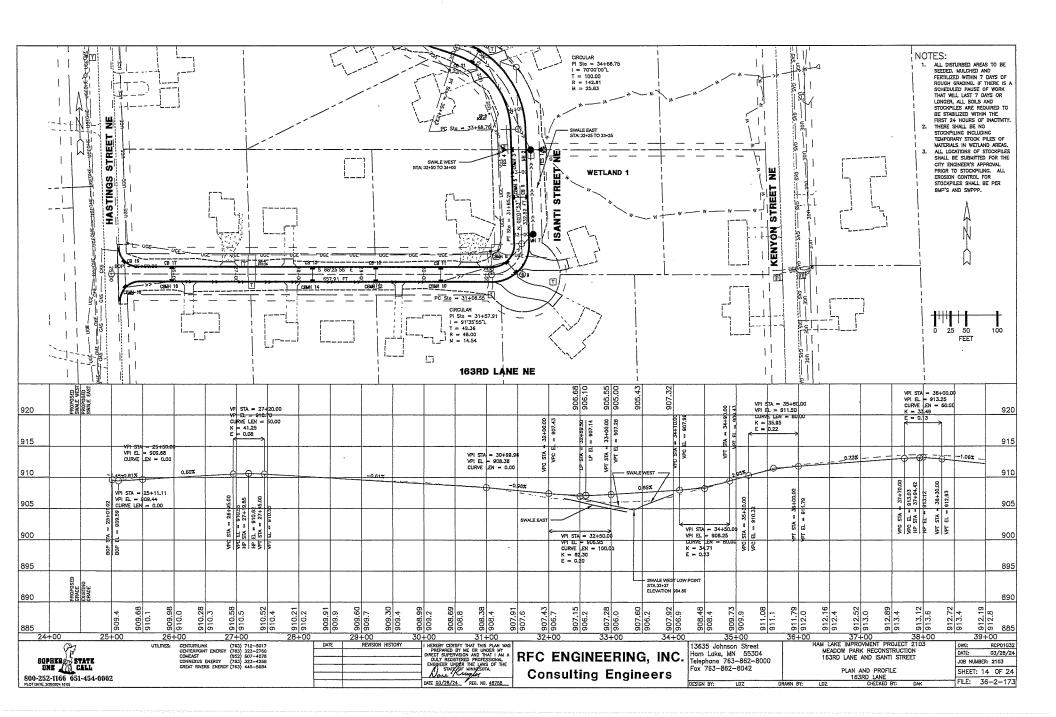


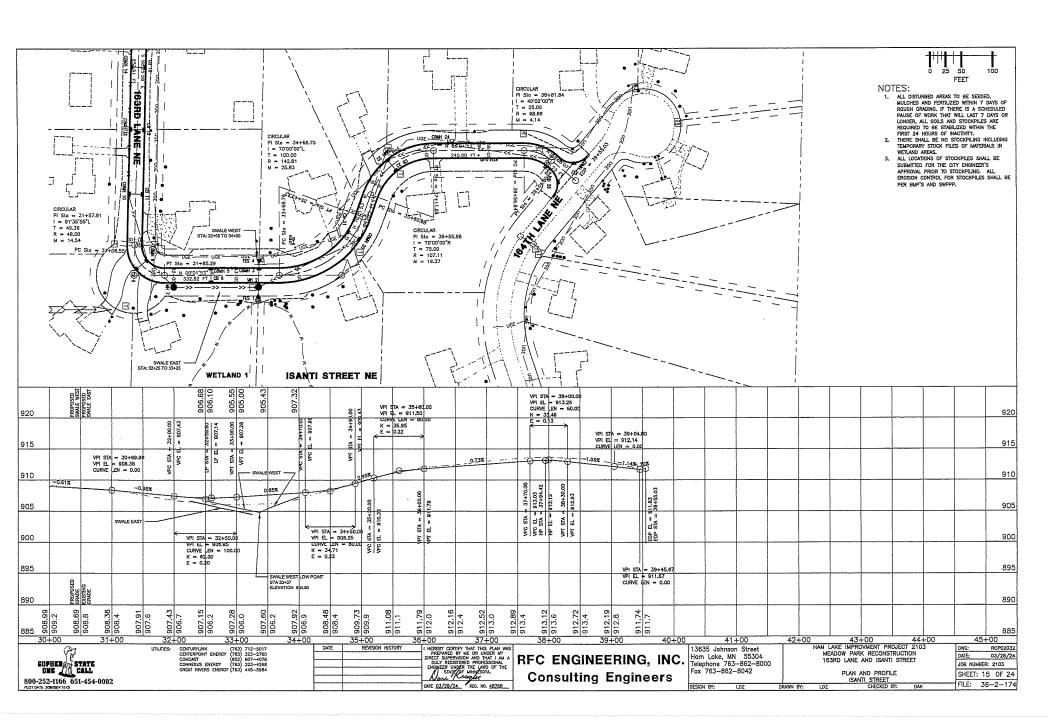


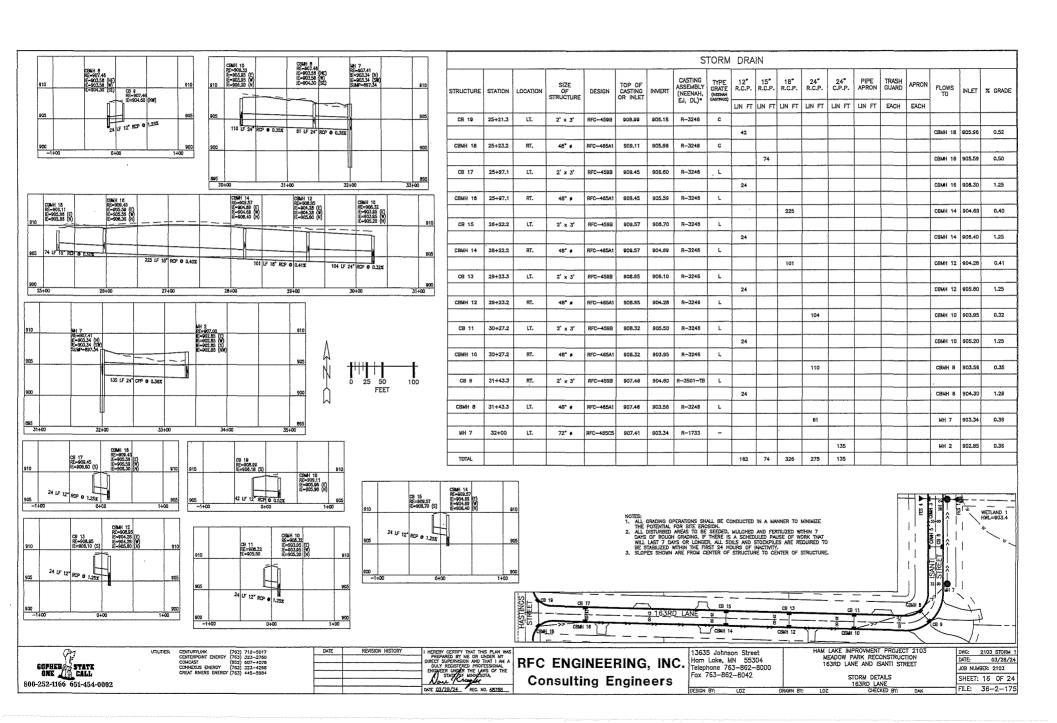


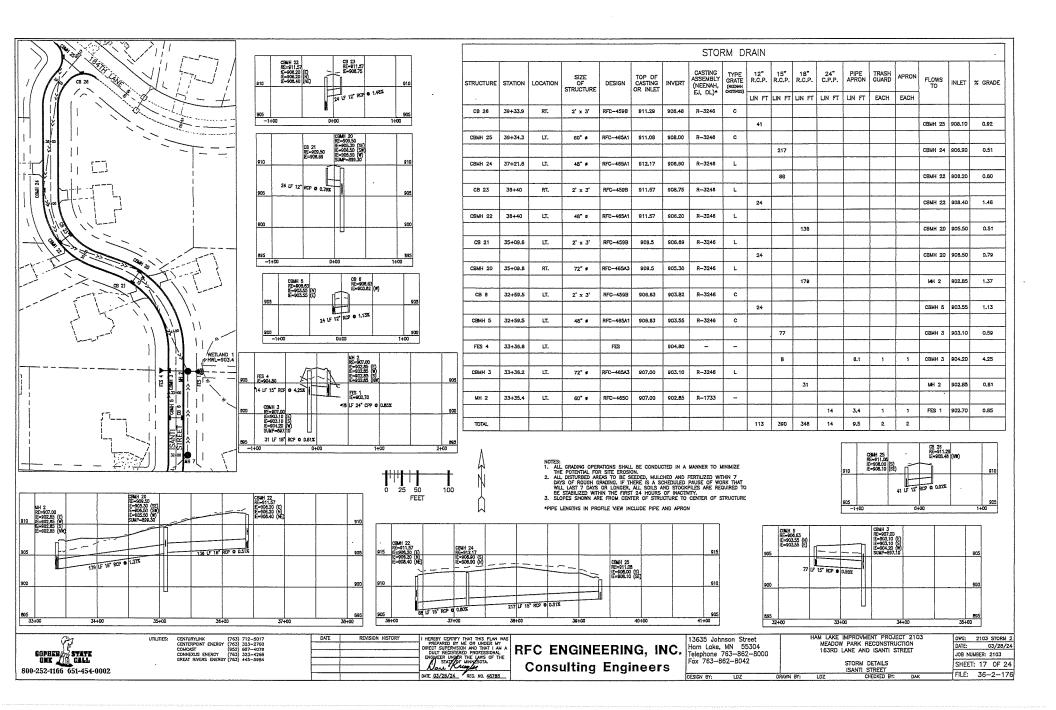


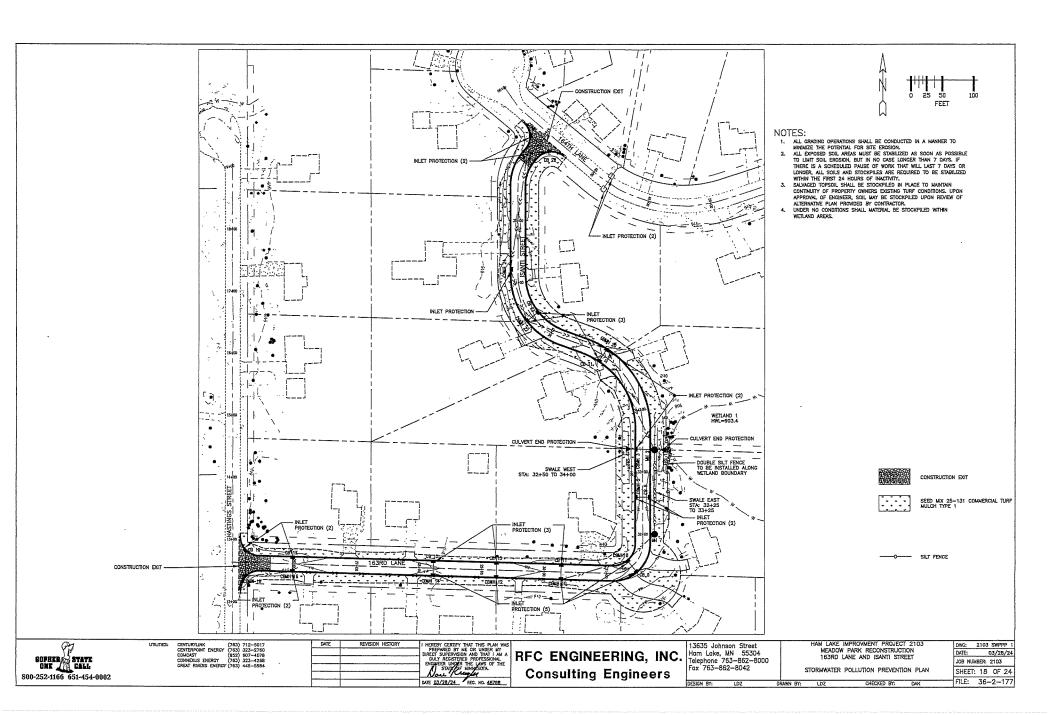












<u>CONSTRUCTION ACTIONT INFORMATION:</u>
<u>WARADOW PARK NORTH OF CONSTRUCTION</u>

WARADOW PARK NORTH OF CONSTRUCTION OF

TOTAL PROJECT DISTURBED AREA IS 2.12 ACRES.

THIS IS A ROAD CONSTRUCTION PROJECT

0.02 ACRES OF NEW IMPERVIOUS SURFACE. 0.04 ACRES OF NEW PERVIOUS SURFACE.

DRAINAGE IS TO REGIONAL PONDS AND WETLANDS LOCATED IN THE CENTER AND EAST OF THE PROJECT. THE CENTER POND DRAINS TO THE POND ON THE EASTERN PORTION OF THE DEVELOPMENT. THE EASTERN POND DRAINS INTO SURROUNDING WETLAND TO THE NORTH ALONG COUNTY OTHER 58-4 DOTO.

CONTACT INPODMATION:
OWNER: CITY OF HAM LAKE, OWNER CONTACT: DENISE WEBSTER CITY ADMINISTRATOR, DWEBSTEROCLHAM-LAKE,MIN,US, 753-434-9555, 15544 CENTRAL AVENUE, HAM LAKE, MIN, 55304

ALTERNATE OWNER CONTACT: DAVID A KRUGLER, CITY ENGINEER, DKRUGLER ORFCENGINEERING, COM 753-862-8000. RFC ENGINEERING INC, 13635 JOHNSON STREET NE, HAM LAKE, MN 55304

ALTERNATE CONTRACTOR CONTACT:
PARTY RESPONSIBLE FOR OPERATION AND MAINTENANCE OF PERMANENT STORMWATER MANAGEMENT SYSTEM: CITY OF HAM LAKE PUBLIC WORKS, JOHN WITKOWSKI, 763-235-1662, 16544 CENTRAL AVENUE, HAM LAKE, MN, 55304

GENERAL CONSTRUCTON, PROJECT INFORMATION:
THE PROJECT CONSISTS OF A STREET RECONSTRUCTION OF THE 15XID LANE AND ISANTI STREET IN THE MEADOW PARK
DEVELOPMENT NORTH OF CONSTANCE BOULDANCE, WORK INCLUDES GRADING, AGGREGATE BASE, PLANT MIXED BITUMINOUS
SUPRACE, STORM DRAINS, AND CONCRETE CURE AND GUTTER.

THE SOILS ON THE SITE ARE PRIMARILY HYDROLOGIC SOIL GROUP TYPE B WITH NO INFILTRATION CAPACITY. THERE IS NO MUCK IN THE WETLANDS. THE GROUNDWATER IN THIS AREA IS HIGH,

<u>GRIEBAL SITE. INFORMATION:</u>
ALL EROSION CONTROL MEASURES MUST BE PLACED PRIOR TO COMMENCEMENT OF LAND DISTURBING ACTIVITIES AND BE WANTAINED UNTIL ALL DISTURBED AREAS ON THE SITE HAVE BEEN RESTORED.

CONSTRUCTION EXITS SHALL BE SURFACED WITH CRUSHED ROCK AND DESIGNATED PRIOR TO CONSTRUCTION (REFER TO DETAIL),

TRENCHES FOR STORM DRAIN PIPE AND STRUCTURES ARE TO BE BACKFILLED BY THE END OF THE WORK DAY.

NO STORMWATER MITIGATION MEASURES ARE REQUIRED AS THE RESULT OF AN ENVIRONMENTAL, ARCHAEOLOGICAL, OR OTHER REQUIRED LOCAL, STATE, OR FEDERAL REMEW OF THE PROJECT.

THE PROJECT IS NOT LOCATED IN A KARST AREA

THE PROJECT DOES NOT DISCHARGE TO A CALCAREOUS FEN LISTED IN MINN. R. 7050.0180, SUBP. 6B.

THE SITE DOES NOT DISCHARGE TO A WATER THAT IS LISTED AS INPAIRED FOR PHOSPHORUS, TURBIDITY, DISSOLVED OXYGEN OR BIOTIC INPAIRMENT.

THE SITE IS WITHIN 1-MILE OF A WATER THAT IS LISTED AS IMPAIRED, HAM LAKE IS IMPAIRED WITH NON-CONSTRUCTION Hg.

SELECTION OF A PERMANENT STORMWATER NANAGEMENT SYSTEM; NEW IMPERVIOUS SURFACE CREATED BY THIS PROJECT IS 0.02 ACRES.

ERCISION PROVENTION PRACTICES:
THERE ARE NO CONSTRUCTION PHASING, VEGETATIVE BUFFER STRIPS, LONG HORIZONTAL SLOPE GRADING FOR THE PROJECT.
THERE ARE UNDISTURBED AREAS WITHIN THE PROJECT LIMITS.

ALL DISTURBED AREAS SHALL BE RESTORED WITH SOD, SEED, WOOD FIBER BLANKET, OR PAVED SURFACE WITHIN SEVEN (7) DAYS OF ROUGH GRADING.

ALL EXPOSED SOIL AREAS MUST HAVE TEMPORARY EROSION PROTECTION OR PERMANENT COVER WITHIN SEVEN (7) DAYS AFTER THE AREA IS NOT ACTIVELY BEING WORKED.

FERTILIZER: Mindot specification 3881, Type 2 Seeding: Mindot Seed Mixture 25-131.
HYDROMULCH: Mindot specification 3884 Type 1 or 3 with application rate per mindot specification 2575.3H.

PROVIDE EROSION CONTROL FABRIC FOR ALL SLOPES STEEPER THAN 1:3.

THERE ARE NO DRAINAGE DITCHES CONSTRUCTED WITH THIS PROJECT,

SEDIMENT CONTROL PRACTICES: THERE ARE NO DRAINAGE DITCHES OR SEDIMENT BASINS FOR THIS PROJECT.

THERE ARE NO SLOPES WITH A GRADE OF 1:3 OR STEEPER WITH A SLOPE LENGTH CREATER THAN 75 FEET.

THERE ARE NO DRAINAGE INFILTRATION BASINS FOR THIS PROJECT.

ALL SEDIMENT CONTROL DEVICES ARE TO BE IN PLACE PRIOR TO UPSTREAM LAND DISTURBING ACTIVITIES.

WITHIN 24 HOURS OF CONNECTION TO A SURFACE WATER, PIPE OUTLETS MUST CONTAIN RIPRAP, SEED AND PLACE RESIDENCE CONTROL BLANKETS ON DISTURBED AREAS WITHIN 200 UNDEAL FEET OF PIPE OUTLETS INCLUDING THE DOWN SLOPE TO THE PIPE OUTLET, SILT FENCING TO BE PLACED AROUND THE DISTURBED AREA AND SILT FENCE ROUTED ACROSS THE TOP OF TOUTLET.

WITHIN 24 HOURS OF CONNECTION TO A SURFACE WATER, SEED AND PLACE EROSION CONTROL BLANKETS ON DISTURBED AREAS WITHIN 200 FEET OF PIPE INLET. INCLIDING THE DOWN SLOPE TO THE PIPE INLET, SLAT FENCING TO BE PLACED AROUND THE SISTERBED AREA, PLACE A SECOND SLIT FENCE ROUTED ARROSS THE TOP OF THE INLET AND PLACE INLET PROTECTION. PIPE INLET PROTECTION SHALL BE PER BIJPS SUCH AS SLIT FENCE OR STRAW BALES STAKED AROUND THE APRON OPENING OR OTHER APPROXED EQUIVALENT.

NITHIN 24. HOURS OF CONNECTION TO A SURPLOC WATER, SEED MAD PLACE ERROSIN CONTROL BLANKETS ON DISTURBED ARBAY WHITHIN 201 SETO OF COCH, BERN INLET, PRACE HOLD REPORTED IN MEDICATE AT HES STRICTURES IS BACKFULED. DATG! BASIN INLET PROTECTION SHALL BE PER BUPS SLICH AS GLEAR ROCK AROUND STEEL PLATE OVER RABINE OR OTHER APPROVED EDUNALEDH TUILL THE CATCH BASIN COSTING IS PLACED. IMMEDIATELY ATTER THE COSTEN IS PLACED, PROVIDE CATCH BASIN INLET PROTECTION PER BUPS SLICH AS FILTER BMG INSERT OR OTHER APPROVED EDUNALEDIT. NO CAPTURED SEDIMENT SHOULD BE ALLOWED TO BROP BUT THE CATCH BASIN.

PROVIDE SILT FENCE DOWNSTREAM OF STOCKPILE AREAS. STOCKPILES ARE NOT TO BLOCK DRAINAGE CONVEYANCE SYSTEMS.

SEDIMENT TRACKED OFFSITE SHALL BE MINIMIZED AND SWEPT ON A DAILY BASIS. TEMPORARY SEDIMENTATION BASINS ARE NOT BEING USED TO REDUCE WETLAND IMPACTS, DUE TO THE HIGH GROUND WATER TABLE AND THE LACK OF RIGHT OF WAY.

DENIATEING AND BASIN DRAWNING.

ALL DEMATERIOR OF ST D DISCHARGE TO SEDIMENT SACKS, ROCK WEEPER, BIO ROLL AREA, ETC. TO PREVENT EROSION AND ANNUALE SEDIMENT DISCHARGING FROM THE SITE. DESCESSINE SEDIMENT-LADDN WATER WILL NOT BE PERMITTED TO DISCHARGE FROM THE SITE. DEVELOPER PRACTICES ARE NOT TO CAUSE OWNSTREAM NURSACK CONDITIONS, EROSION, OR NON-PERMITTED WELLAND BUNDATION CAUSING AUTORISES MARIOS. DISCHARGE RION DEVELOPERING MILL GET OF WELLANDS. LAGRE VOLUMES OF DEVIATEING WILL REQUIRE DISCHARGE KIND DESCHARGE RION DESCHARGEN WILL REQUIRE DISCHARGE WILL RECURS DEVIATEING WILL REQUIRE DISCHARGE WILL RECURS DESCHARGE WILL RECURS

ADDITIONAL BMPS FOR SPECIAL WATERS AND DISCHARGES TO WETLANDS;
THE PROJECT DOES DISCHARGE INTO OR WITHIN 1 MILE OF SPECIAL WATERS.

THE STORM DRAIN SYSTEM WAS SET UP TO DISTRIBUTE THE STORMWATER RUNOFF INTO THE PROJECT PONDS AND WETLANDS AS CLOSE TO EXISTING CONDITIONS AS POSSIBLE. THIS INCLUDED PROVIDING STORM DRAIN ON BOTH SIDES OF THE STREET IN ORDER TO ACHIEVE THIS. THE DRAINAGE IS PENDING APPROVAL BY COON CREEK WATERSHED DISTRICT.

THERE IS NO CONVERSION OF WETLANDS INTO STORMWATER PONDS.

INSPECTION AND MANTENANCE:
THE CONTRACTOR SHALL PLACE A RAIN GAUGE ON THE PROJECT SITE AT A LOCATION APPROVED BY THE ENGINEER. RAINFALL
DATA SHALL BE KEPT WITH THE SWPPP RECORDS.

THE CONTRACTOR MUST INSPECT THE CONSTRUCTION SITE ONCE EVERY SEVEN (7) DAYS DURING ACTIVE CONSTRUCTION AND WITHIN 24 HOURS AFTER A RAINFALL EVENT ORGATER THAN 0.5 INCHES IN 24 HOURS. INSPECTIONS AND MAINTEMANCE TO BE RECORDED IN WITHING. THE SYMPPP INSPECTION FOR THE CONSTRUCTION IS ON BE CONDUCTED IN

INSPECTIONS FORMS ARE AVAILABLE AT: https://tinyurl.com/zarmtaki SELECT THE APPROPRIATE INSPECTION FORM FROM THE UST.

THE CONTRACTOR WILL BE RESPONSIBLE FOR THE OPERATION AND MAINTENANCE OF TEMPORARY AND PERMANENT WATER QUALITY MANAGEMENT DEVICES, AS WELL AS ALL EROSION AND SEDIMENT CONTROL, FOR THE DURATION OF THE PROJECT.

CONTRACTOR MUST INSPECT ALL EROSION PREVENTION AND SEDIMENT CONTROL BMPS AND POLLUTION PREVENTION MANAGEMENT MEASURES TO ENSURE INTEGRITY AND EFFECTIVENESS. CONTRACTOR MUST REPAIR, REPLACE OR SUPPLEMENT ALL NONFUNCTIONAL BMPS WITH PUNCTIONAL BMPS BY THE ROD OF THE NOTE DISENSES DMY ATTER DISCOVERY UNLESS ANOTHER TIME FRAME IS SPECIFIED BELOW. CONTRACTOR MAY TAKE ADDITIONAL TIME IF FREID CONDITIONS PREVENT ACCESS TO THE MED.

DURING EACH INSPECTION, CONTRACTOR MUST INSPECT SURFACE WATERS, INCLUDING DRAINAGE DITCHES AND CONVEYINCE SYSTEMS BUT NOT CLIRB AND CUTTER SYSTEMS, FOR EVIDENCE OF EROSION AND SEDIMENT DEPOSITION. CONTRACTOR MUST REMOVE ALL DELTAS AND SEDIMENT DEPOSITION IN SURFACE WATERS, INCLUDING DRAINAGE WAYS, CATCH BASHIS, AND OTHER DRAINAGE SYSTEMS AND RESTABLIZE THE AREAS WHERE SEDIMENT REMOVAL, RESULTS IN EXPOSED SOIL. CONTRACTOR MUST COMPLETE REMOVAL, AND SHELLIZED IN WITHIN SEVEN (7) CALEDRAD RAYS OF DESCOVERY UNLESS PRECLUDED BY LEOK, RESULVATORY, OR PHYSICAL ACCESS CONSTRAINTS, CONTRACTOR MUST USE ALL RESOURCE TO PHYSICAL ACCESS CONSTRAINTS, CONTRACTOR MUST USE ALL RESOURCE TO STANKING ACCESS. CONTRACTOR OF SEEDENCH SECTION OF SECTI

CONTRACTOR MUST INSPECT CONSTRUCTION SITE VEHICLE BUT LOCATIONS, STREETS AND CURB AND GUITER SYSTEMS WITHIN AND ADJACONT TO THE PROJECT FOR SEDIMENTATION FROM EROSION OR TRACKED SEDIMENT FROM VEHICLES. CONTRACTOR MUST REMOVE SEDIMENT FROM ALL PAPED SURFACES WITHIN ONE () CALPIANDA DV OF DISCOVERY OR, IF APPLICABLE, WITHIN A SHORTER TIME TO AVOID A SAFETY HAZARO TO USERS OF PUBLIC STREETS.

REPAIR, REPLACE OR SUPPLEMENT ALL PERIMETER CONTROL DEVICES WHEN THEY BECOME NONFUNCTIONAL OR THE SEDIMENT REACHES 1/2 OF THE HEIGHT OF THE DEVICE.

CONTRACTOR MUST DRAIN TEMPORARY AND PERMANENT SEDIMENTATION BASINS AND REMOVE THE SEDIMENT WHEN THE DEPTH OF SEDIMENT COLLECTED IN THE BASIN REACHES TWO FEET OR 1/2 THE STORAGE VOLUME, WHICHEVER IS LESS, WITHIN 72-HOURS OF DISCOVERY.

THE CONTRACTOR SHALL IMPLEMENT THE FOLLOWING POLLUTION PREVENTION MANAGEMENT MEASURES ON THE SITE:

SOLID WASTE: COLLECT SEDIMENT, ASPHALT AND CONCRETE MILLINGS, FLOATING DEBRIS, PAPER, PLASTIC, FABRIC, CONSTRUCTION AND DEBNOLITION DEBRIS, AND OTHER WASTES MUST BE DISPOSED OF PROPERLY OFFSITE AND MUST COMPLY WITH MPCA DISPOSAL, REQUIREMENT,

MEZARDUS MATERIALS CIL, CASCILIE, PAINT AND ANY HAZARDUS SUBSTANCES MUST BE PROPERLY STORED, INCLUDING SECONDARY CONTAINEMT, TO PREVENT SPLILS, LAUS OR OHIER DISCHARGE. BESTRICTED ACCEST TO STORAGE ASSA MUST BE PROVIDED TO PREVENT VANDALISM. STORAGE AND DISPOSAL OF HAZARDUS WASTE MUST BE IN COMPLIANCE WITH JPCA RECULTIONS.

ENTERNAL WASHING OF TRUCKS, INCLUDING CONCRETE DELATERY TRUCKS, AND OTHER CONSTRUCTION NEBICIZES MUST BE LIMITED TO A DEFENDE AREA OF THE STE. RINORF MUST BE CONTAINED AND WASTE PROPERTY DISPOSED OF, NO ENGINE DEGRESSING IS ALLOWED ON SITE. CONCRETE WASHOUT ON SITE MUST BE CONTAINED IN A LEAK-PROOF CONTINUMENT FACULTY OR INFERMEDIE LINER.

THE CITY IS RESPONSIBLE FOR LONG TERM MAINTENANCE OF THE STORM DRAIN INCLUDING THE SUMPS (GRIT CHAMBERS). THE CRIT CHAMBERS ARE TO BE INSPECTED YEARLY AND CLEANED OUT AS NECESSARY TO MAINTAIN FUNCTION.

THE CONTRACTION IS RESPONSIBLE FOR MONITORING AR POLLUTION AND DISURRING IT DOES NOT EXCERD LINES SET BY LOCAL, STATE, OR REDEALS, REGULATIONS. THIS INCLUMES DUST GREATED BY WORK BEING PERFORMED IN THE SITE. AR POLLUTION AND DUST CONTROL, CORRECTION ARE CONSIDERED INSUBDITAL TO THE UNIT BID PRICES FOR WHICH WORK IS BEING PERFORMED. AND DUST CONTROL MESSIERS MAY BE REQUIRED BY THE ENGINEER.

INM. STABILIZATION.
THE CONTRACTOR MUST ENSURE FINAL STABILIZATION OF THE SITE. FINAL STABILIZATION IS ACHEDIED WHEN ALL SOIL
THE CONTRACTOR MUST ENSURE FINAL STABILIZATION OF THE SITE. FINAL STABILIZATION IS ACHEDIED BY A UNFORM PERENNAL
VECETATION CONSER WITH A DENSITY OF TO PERENT OF THE PERSONNEL STABILIZATION OF THE RELIVALENT MEANS
NECESSARY TO PREVENT SOIL FAILURE UNDER EROSIVE CONDITIONS.

ALL TEMPORARY EROSION PROTECTION, INCLUDING SILT FENCE, ARE TO BE REMOVED AFTER FINAL STABILIZATION OF THE SITE. RECORDS, REPUBLISH.

ALL REDURS HENDON: THE NPOES PERMIT AND THIS SWPPP SHALL REMAIN IN EFFECT UNTIL ALL LAND DISTURBING ACTIVITY
ALL REQUIRED HIS TO THE NPOES PERMIT AND THIS SWPPP SHALL REMAIN IN EFFECT UNTIL ALL LAND DISTURBING ACTIVITY
HAS BEEN COMPLETED, ALL FINAL RESTORATION HAS BEEN COMPLETED AND THE NOTICE OF TERMINATION FORM HAS BEEN
SUBMITTED TO THE MINNESOTA POLLUTION CONTROL AGENCY (MPCA).

REFER TO OTHER SHEETS OF THIS PLAN SET FOR DETAILED CONSTRUCTION INFORMATION. EXISTING AND PROPOSED GRADES FOR THE ROADWAY ARE SHOWN ON THE PLAN AND PROFILE SHEETS AND ON THE CROSS SECTION SHEETS.

THE CONTRACTOR SHALL MAINTAIN A COPY OF THE PLANS ONSITE AT ALL THISE UNITED THE CONTRACTOR SHALL UPDATE THE SAPPP AS NECESSARY TO REPLECT CURRENT CONORITIONS ON THE SITE. CONTRACTOR IS TO PROVIDE THE ENGINEER A COPY OF THE REVISED SWPPP. THE REVISED SWPPP IS TO BE MAINTAINED WITH RECONSTRUCTION SET OF PLANS.

THE CONSTRUCTION PLANS, INCLUDING THE SWPPP, AND THE SWPPP INSPECTION REPORTS ARE TO BE AVAILABLE TO THE ENGINEER AND TO THE INPCA AND COON CREEK WATERSHED DISTRICT INSPECTORS AT ALL TIMES.

THE CONTRACTOR IS TO PROVIDE THE ENGINEER A COPY OF THE SWPPP INSPECTION REPORTS WITHIN SEVEN (7) DAYS AFTER THE INSPECTION.

THE CONTRACTOR IS TO PROVIDE THE ENGINEER A COPY OF THE REVISED SWPPP WITHIN SEVEN (7) DAYS AFTER THE CONTRACTOR REVISES THE SWPPP.

ALL SWPPP INSPECTIONS AND ALL BMPS SHALL BE PLACED UNDER THE SUPERMISION OF A CONSTRUCTION INSTALLER CERTIFIED BY THE MPCA. THE CONSTRUCTION SITE SHALL BE MANAGED AND MAINTAINED BY A MPCA CERTIFIED CONSTRUCTION SITE MANAGEMENT.

THE CONTRACTOR SHALL PROVIDE THE CITY WITH A COPY OF CONSTRUCTION INSTALLER CERTIFICATION AND CONSTRUCTION SITE MANAGEMENT CERTIFICATION. A COPY OF THE CERTIFICATIONS, INCLUDING SWPPP DESIGNER, SHALL BE KEPT WITH THE SWPPP.

THE SWPPP, THE SWPPP INSPECTIONS REPORTS AND MAINTENANCE RECORDS SHALL BE KEPT FOR 3 YEARS.

DRAINAGE CALCULATIONS AND DRAINAGE WAPS WILL BE KEPT BY THE CITY FOR AT LEAST 3 YEARS.

- SPONENCE OF EROSION CONTROL

 1. DETAIN ALL NECESSARY PERMITS, INCLIDING NPDES GENERAL STORMWATER PERMIT.

 2. CLEAR AND NEEDS STEE SEMILENT CONTROL DEVICES AND ROCK CONSTRUCTION EXITS.

 3. PLACE ALL PERMICIPE SEMILENT CONTROL DEVICES AND ROCK CONSTRUCTION EXITS.

 4. CONTROL TO ABBONCER FOR APPROVAL OF SEDIMENT CONTROL DEVICES.

- 4. CONTACT CITY EMPOREE FOR APPROVAL OF SEDIMENT CONTROL DEVICES.

 FRUCH IN GRADE.

 FRUCH IN GRADE

 FRUCH IN GRADE

 FRUCH IN GRADE

 FRUCH STORM FRUCH CONTROL DEVICES AS NECESSARY.

 FRUCE STORM ORAN SYSTEM

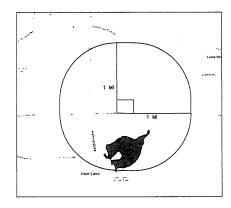
 RE-AUGUST TEMPORAY EXISTING CONTROL DEVICES AS NECESSARY, PLACE STORM DRAIN INLET PROTECTION AND OUTLET FRUITECTION DEVICES AS NECESSARY.

 FRUCE STORM FRUMENT.

 10. AFTER ALL DISTURBED AREAS HAVE BEEN STABILIZED, OSTAIN APPROVAL OF CITY ENGINEER.

 11. CONTRACTOR TO REMOVE ALL TEMPORARY EXISTING CONTROL DEVICES AFTER ACCEPTANCE BY THE CITY.

TABULATION SI	JMMAR	ľΥ
ITEM	UNIT	TOTAL
BILT FENCE	LF.	268
FES/PIPE OUTLET PROTECTION	EACH	2
CATCH BASIN INLET PROTECTION	EACH	24
CLASS II RIPRAP W/ FABRIC	C.Y.	9.5
GEOTEXTILE FILTER FABRIC	S.Y.	34.2
HYDROLIULCH TYPE 6	ACRE	7.1
THE ESTAGE STREETS SEED MX 25-131	ACRE	1.1





I HEREBY CERTIFY THAT THIS PLAN WAS PREPARED BY ME OR UNDER MY DIRECT SUPPRISON AND THAT I AN A DULY REDISTRED PROFESSIONAL PROPERTY OF THE STATE OF CENTURYLINK (763) 712-5017 CENTERPOINT ENERGY (763) 323-2760 COMCAST (952) 507-4078 CONNEXUS ENERGY (763) 323-4268 GREAT RIVERS ENERGY (763) 445-5984

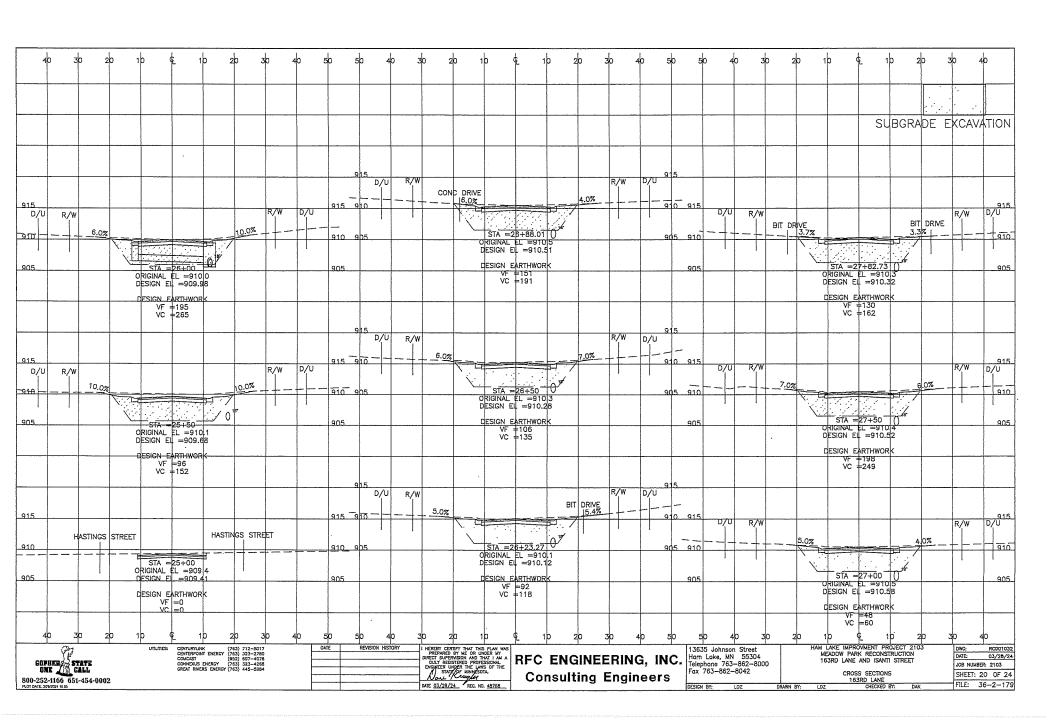
RFC ENGINEERING, INC. Consulting Engineers

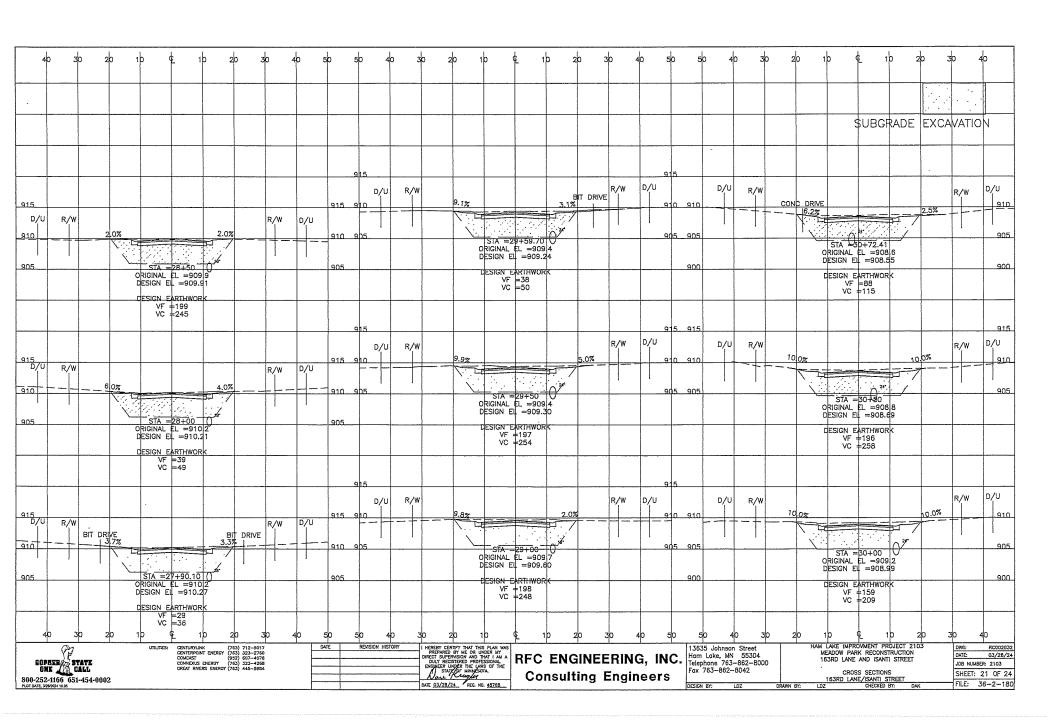
13635 Johnson Street Ham Lake, MN 55304 Telephone 763-862-8000 Fax 763-862-8042

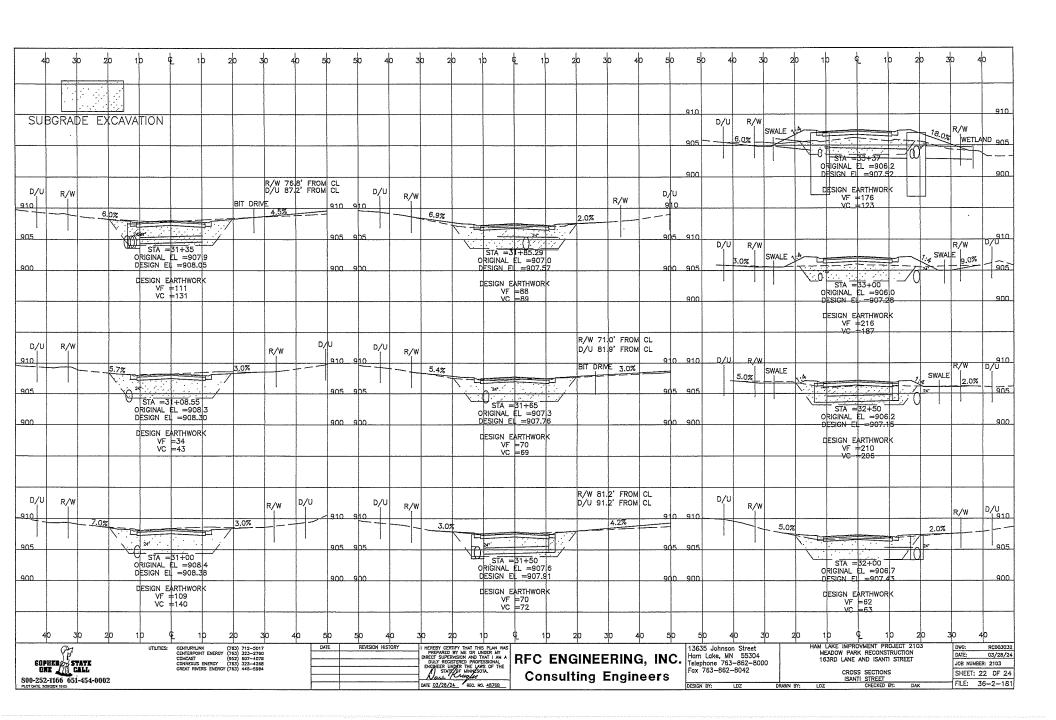
HAM LAKE IMPROVMENT PROJECT 2103 MEADOW PARK RECONSTRUCTION 163RD LANE AND ISANTI STREET STORMWATER POLLUTION PREVENTION PLAN

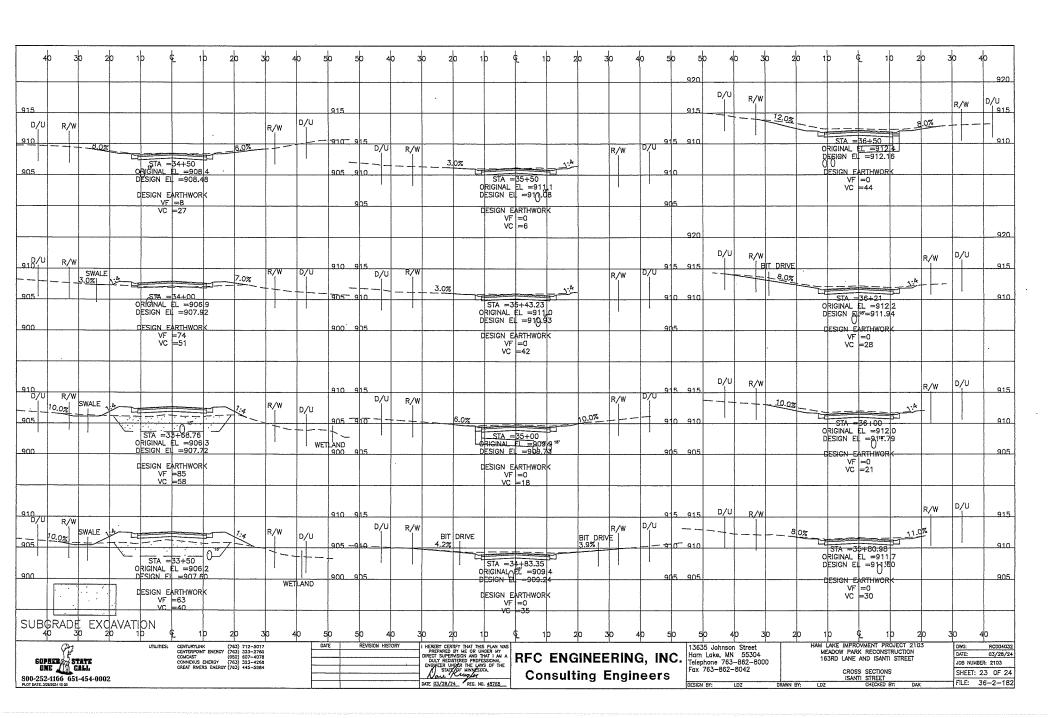
CHECKED BY:

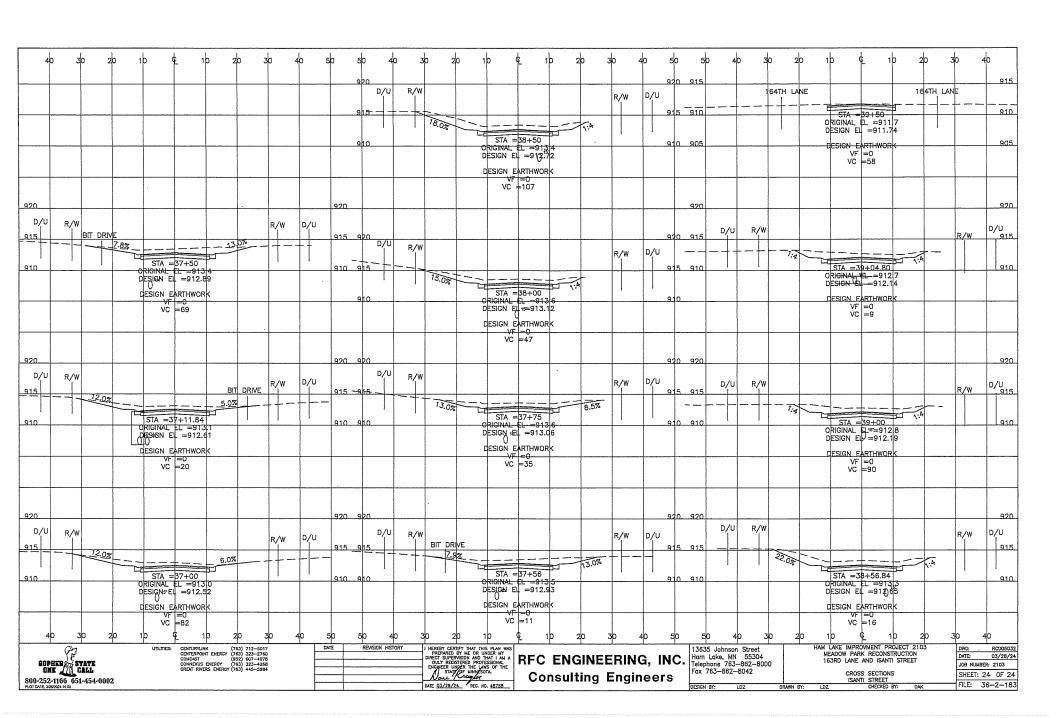
DWG: 2103 SWPPP 2 03/25/24 JOB NUMBER: 2103 SHEET: 19 OF 24 FILE: 36-2-178













Office (763) 862-8000 Fax (763) 862-8042

Memorandum

Date:

March 27, 2024

To:

Mayor and Councilmembers

From:

Tom Collins, City Engineer TPC

Subject:

2024 Street Maintenance Program bids

Introduction:

The City of Ham Lake has entered into a Joint Powers Agreement with thirteen other local cities to form the North Metro Regional Street Materials Regional Group. The group of cities has a Joint Powers Agreement to combine certain bid items to reduce the number of contracts needed and hopefully achieve lower bids from contractors.

Discussion:

The results of the March 15th bid opening for the 2024 street maintenance are attached. The bid results and recommendation has been discussed with Superintendent John Witkowski.

Allied Blacktop is the low bidder for FA-1 1/8" seal coat aggregate and CRS-2P seal coat oil, with a bid of \$1.54 per square yard and \$2.25 per gallon respectively. The bid amounts to \$20,629.84 for the 13,396 square yards of seal coat aggregate and \$8,138.25 for the 3,617 gallons of polymer seal coat oil for a total of \$28,768.09. The total seal cost low bid is 2.75% over the estimated cost of \$27,997.80.

Sir Lines-A-Lot is the low bidder for latex paint markings, parking lot markings and symbols, with bids of \$37.50, \$160.00 and \$180.00 per gallon respectively. The 1,200 gallons is enough paint to re-stripe the existing striped MSA streets centerline, turn lanes and fog lines, the 14 gallons is enough to stripe the City Hall, Fire Station #1, Senior Center and Tennis Court parking lots and the 20 gallons is enough paint for stop lines, single arrows, double arrows and crosswalks. The bid amounts to \$50,840.00, which is 20.1% over the estimated cost of \$42,340.

Allied Blacktop Company is the low bidder for crack sealing, with a "route and seal" bid of \$0.55 per lineal foot. For the 51,615 lineal foot quantity, the bid amounts to \$28,388.25. The crack sealing low bid is 12.7% under the estimated cost of \$32,517.58

The total of the three low bids is \$107,996.34. This is 5.00% over the total estimated cost of \$102,855.38.

Recommendation:

It is recommended that the City concur by motion to award to the low bidders for seal coating, striping/symbols and crack sealing to Allied Blacktop Company, Sir Lines-A-Lot and Allied Blacktop Company respectively.

	2024 Street Maintenance Program (#8970743)						71 =						
	Owner: Coon Rapids MN, City of												
	Solicitor: Coon Rapids MN, City of					37							
	03/15/2024 10:00 AM CDT										100		
	Line Item Description	UofM	Quantity	Sir Li	nes-A-Lot	Fahrner Ası	phalt Sealers, LLC	Allied Black	ktop Company		alt Surface ologies Corp.		st Asphalt & Itenance
				Unit Price	Extension	Unit Price	Extension	Unit Price	Extension	Unit Price	Extension	Unit Price	Extension
	BID SCHEDULE NO. 1 - SEAL COATING										A	-	
	Dresser Trap Rock (Base Bid) - Furnish and 1 Install FA-2 Aggregate	SY	127					\$2.50	\$317.50	\$1.50	\$190.50		
	Dresser Trap Rock (Base Bid) - Furnish and 2 Install FA-1 1/8?	SY	88766					\$1.54	\$136,699.64	\$1.50	\$133,149.00		
	3 Furnish and Install CRS-2 Seal Coat Oil	GAL	16800				1.	\$2.20	\$36,960.00	\$3.00	\$50,400.00		
	4 Furnish and Install CRS-2P (Polymer Mod)	GAL	10229					\$2.25	\$23,015.25	\$3.30	\$33,755.70		
Total:					\$0.00		\$0.00		\$196,992.39		\$217,495.20		\$0.0
	BID SCHEDULE NO. 1A - SEAL COAT ALTERNAT	E											
	Granite Alternate - Furnish and Install FA-2 5 Aggregate Granite Alternate - Furnish and Install FA-1 6 (Modified 1/8?) 7 Furnish and Install CRS-2 Seal Coat Oil	SY SY GAL	127 88766 16800					\$2.40 \$1.54 \$2.20	\$304.80 \$136,699.64 \$36,960.00	\$1.50 \$1.50 \$3.00	\$190.50 \$133,149.00 \$50,400.00		
214.70	8 Furnish and Install CRS-2P (Polymer Mod)	GAL	10229					\$2.25	\$23,015.25	\$3.30	\$33,755.70		
Total:	BID SCHEDULE NO. 2 - PAVEMENT MARKING	S			\$0.00		\$0.00		\$196,979.69		\$217,495.50		\$0.00
	9 Furnish and Install Street Markings	GAL	4002	\$37.50	\$150,075.00					\$0.00	\$0.00		
1	10 Furnish and Install Parking Lot Markings	GAL	56	\$160.00	\$8,960.00					\$0.00	\$0.00		
	11 Furnish and Install Symbol Markings	GAL	721	\$180.00	\$129,780.00					\$0.00	\$0.00		
Total:	BID SCHEDULE NO. 3 - CRACK SEALING	1			\$288,815.00		\$0.00		\$0.00		\$0.00		\$0.0
	Furnish and Install Street Rout & Seal Crack 12 Sealing Furnish and Install Street Blow & Go Crack	LF	383600			\$1.45	\$556,220.00	\$0.55	\$210,980.00	\$1.55	\$594,580.00	\$0.58	\$222,488.00
	13 Sealing Furnish and Install Trail Rout & Seal Crack	LF	565817			\$1.39	\$786,485.63	\$0.50	\$282,908.50	\$1.45	\$820,434.65	\$0.58	\$328,173.8
	14 Sealing Furnish and Install Trail Blow & Go Crack	LF	0.00E+00			\$1.45	\$0.00	\$0.00	\$0.00	\$3.50	\$0.00	\$0.58	\$0.0
	15 Sealing	LF	8600			\$1.39	\$11,954.00	\$0.55	\$4,730.00	\$2.50	\$21,500.00	\$0.58	\$4,988.00
Total:				1.000	\$0.00		\$1,354,659.63		\$498,618.50		\$1,436,514.65		\$555,649.86
	BID SCHEDULE NO. 4 - FOG SEALING - STREET	S											
	16 Furnish & Install Street Fog Sealing	GAL	11134					\$9.79	\$109,001.86	\$8.00	\$89,072.00		
Total:					\$0.00	-	\$0.00		\$109,001.86	1,747	\$89,072.00		\$0.00
	BID SCHEDULE NO. 5 - FOG SEALING - TRAILS & PARK	ING LOT	S										
	17 Furnish & Install Trail Fog Sealing 18 Furnish & Install Parking Lot Fog Sealing	GAL	13297 5887					\$4.90 \$4.85	The state of the s	\$9.00 \$9.00	\$119,673.00 \$52,983.00		
Total:	A VI CO VI C				\$0.00		\$0.00	400.00	\$93,707.25		\$172,656.00		\$0.00

Meeting Date: April 1, 2024

<u>CITY OF HAM LAKE</u>

STAFF REPORT

To: Mayor and Councilmembers

From: Mike Raczkowski, Fire Chief, on behalf of the

Fire Department Liaisons

Item/Title/Subject: Wildland Vehicle

Introduction/Discussion:

The Fire Department Liaisons Mayor Kirkham and Councilmember Parranto and myself have been discussing the addition/replacement of a wildland vehicle for the Fire Department. The vehicle being proposed, which would be acquired through the DNR Rural Fire Department assistance program, is a 2013 GMC 1 Ton Pickup for the purchase price of \$14,400. An additional \$4,600 for graphics, hand tools, and minor maintenance items will be needed. The funds to cover the cost of this vehicle and additions will come from the Fire Department Capital Improvement Fund. This fund's potential shortage will increase in 2025, but will correct itself in 2026. This vehicle will have a life span of 15-20 years, giving the city needed coverage on the east side while saving the city \$40,000.

We will need to also purchase a wildland skid for approximately \$14,000 to complete this truck. This skid is removable and can be moved between trucks if needed. It has a life span of 30 years. The funds for this will come from the Fire Department's General Fund Capital asset line.

Recommendation:

Authorize the purchase of a 2013 GMC 1-ton Pickup from the DNR for \$14,400 and additional equipment for \$4,600 from Fund 420-Fire Department Capital Improvement Fund. Authorize purchasing Wildland skid for \$14,000 from General Fund Capital Equipment Assets.



ITASCA, IL 60143-2072

PHONE

BILL TO

(800) 323-0244 (630) 735-3560

FAST ATTACK QUOTE

QUOTE DATE
QUOTE VALIDITY
CUSTOMER ACCOUNT
PO#

SHIP TO		

PAYMENT	FOB POINT	SALES MANAGER
NET 15		JIM DARLEY
Subject to Credit	ORIGIN	
Approval		jimdarley@darley.com

LINE ITEM	PART NUMBER	PART DESCRIPTION	QTY	UNIT PRICE	EXTENDED	TOTAL
		FAST ATTACK 1 - Davey 13HP Pump - Honda: Electric Start * self priming * 200 gallon poly water tank * pressure gauge * 1.5" welded Stainless Steel auxiliary suction with a 2.5" adapter * 1.5" tank to pump * All welded Stainless Steel manifold painted red, including 1" tank fill - 1" pump to booster reel - 1.5" NST discharge * chrome caps * electric booster reel with 100' of 1" booster hose * Guzzler hand primer.		\$11,650.00	\$11,650.00	
		FA 1 - PUMP UPGRADES				
AK314		AK 314 6.5 HP Twin Impeller Honda with electric start.		\$ (850.00)	\$ (850.00)	
AK 301		10 HP Davey - 2 Stage - Briggs		\$ (405.00)	\$ (405.00)	
AK 313		AK 313 - 10 HP DAVEY - Twin Impeller - Yanmar diesel - Electric start		\$2,950.00	\$2,950.00	
	And the second	FA2 - OPTION 1				
		FAST ATTACK 2 Option 1 - Darley 1.5AGE (high pressure / gear driven) 21 HP Honda gas engine: Electric Start * exhaust primer * 200 gallon poly water tank * illuminated pressure gauge, 2" welded Stainless Steel auxiliary suction with a 2.5" adapter * 2" tank to pump * All welded Stainless Steel manifold painted blue, including 1" tank fill - 1" pump to booster reel - 1.5" NST discharge * chrome caps * electric booster reel with 100' of 1" booster hose		\$15,935.00	\$15,935.00	
。計構的		FA2 - OPTION 1 PUMP UPGRADES				
		1.5AGE24 Kubota		\$13,405.00	\$13,405.00	
		AP 01707 - 12 volt Fluidless primer with Digitrol Interface		\$2,550.00	\$2,550.00	

LINE ITEM	PART NUMBER	PART DESCRIPTION	QTV	UNIT PRICE	EXTENDED	TOTAL
	Credit	18HP Briggs Vanguard in lieu of 21HP Honda		-\$750.00	-\$750.00	
		FA 2- OPTION 2			. 17.	
		FAST ATTACK 2 Option 2 - Darley 2BE (multi-purpose/direct drive) 21 HP Honda gas engine: Electric start * exhauset primer * 200 gallon poly water tank * illuminated pressure gauge, 2.5" welded Stainless Steel auxiliary suction with a 2.5" adapter * 2.5" tank to pump * All welded Stainless Steel manifold painted blue, including 1" tank fill - 1" pump to booster reel - 1.5" NST discharge * chrome caps * electric booster reel with 100' of 1" booster hose		\$15,935.00	\$15,935.00	
		FA2 - OPTION 2 PUMP UPGRADES				
		2 BE 24 Kubota		\$12,420.00	\$12,420.00	
		AP 01707 - 12 volt Fluidless primer with Digitrol Interface		\$2,550.00	\$2,550.00	
	Credit	18HP Briggs Vanguard in lieu of 21HP Honda		-\$750.00	-\$750.00	
		Tank Upgrades;				
		150 Gallon tank - 48"W x 96"L with a 34" platform		\$0.00	\$0.00	
		250 Gallon tank - 48"W x 96"L with a 34" platform		\$530.00	\$530.00	
		300 Gallon tank - 48"W x 96"L with a 34" platform		\$830.00	\$830,00	
		400 Gallon tank - 48"W x 96"L with a 34" platform		\$1,975.00	\$1,975.00	
		Foam:Cell, Built-In Foam Tank (10 Gallon)		\$650,00	\$650.00	
		AR317 - FRC tank level gauge - Water		\$700.00	\$700.00	
		TMP WLA 260-A00 - FRC tank level gauge - Foam		\$700.00	\$700.00	
		Set of 5" x 16" risers upgrade		\$785.00	\$785.00	
		Set of 8" x 16" risers upgrade.		\$1,230,00	\$1,230.00	
		BOOSTER REEL UPGRADES				
		Roller & Spool Assembly / Hose Guide		\$335.00	\$335,00	
		Upgrade to a large steel Booster Reel, Electric, 150' Capacity		\$775.00	\$775.00	
		Upgrade to a large aluminum Booster Reel, Electric, 200' Capacity		\$1,175,00	\$1,175.00	
	,	Additional Low Profile Booster reel with 100' of 1" booster hose		\$1,545.00	\$1,545.00	
		Additional Large Steel Booster reel only		\$1,480.00	\$1,480.00	
		Additional Large Aluminum Booster reel only		\$1,975.00	\$1,975.00	
		BG 28150 - Additional Booster Hose 50' x 1" Red		\$460.00	\$460.00	
	2	BG 281100 - Additional Booster Hose 100' x 1" - Red		\$660,00	\$660.00	
				•		***

LINE ITEM	PART NUMBER	PART DESCRIPTION	QTY	UNIT PRICE	EXTENDED	TOTAL
		10' x 1" Whipline - NET PRICING		\$200.00	\$200.00	
		BL 38501 - Additional Lightweight Booster Hose 50' x 1" - Red		\$490.00	\$490.00	
	1 *	BL 38502 - Additional Lightweight Booster Hose 100' x 1" - Red		\$600.00	\$600.00	
		Credit for booster reel and hose - (Plumbing remains)	7	-\$900.00	-\$900.00	
14/42		Foam Equipment				
		Foam, Inductor/Mixer, Darley Foam Flurry "Around the Pump" Foam Proportioner (suction side)		\$945.00	\$945.00	
		Foam, Proportioning System, Darley Fast Foam (discharge side / available on FA 2 units only)		\$4,980.00	\$4,980.00	
		Nozzles:				
		1"Pistol Grip shut off only (part # AM 073) / NH threads		\$210.00	\$210.00	
		1" aerating foam nozzle 15 GPM - (part # H00014) / NH threads		\$150.00	\$150.00	
4		1" dual flow nozzle - 10 and 30 GPM (part # BB 097) / NH thread		\$165.00	\$165.00	
N. J.		M(scellaneous:	10. 9V			
		Hose Tray to Fit 200' of 1.5" Hose with Mattydale Swivel		\$825.00	\$825,00	
	,	Additional 1" NST discharge		\$155.00	\$155.00	
		Additional 1.5" NST Discharge w/ Cap		\$240.00	\$240.00	
1.		Additional 2.5" NST Discharge w/ Cap (2.5" Valve / available on FA 2 option 2 units only)		\$335.00	\$335.00	
		LED Work Light		\$170.00	\$170.00	
	第7. 查询	Notes		\$2 m 4		建 物的

Special Terms:

- 1. Sales tax where applicable is not included in quote.
- 2. Customer P.O. constitutes acceptance of these terms.
- 3. Quote expires in 60 days herein.
- 4. All freight is FOB Chippewa Falls, WI 54729, unless otherwise noted.
- 5. Crating charges need to be determined for final pricing.

SUBTOTAL	
SALES TAX	
FREIGHT	
TOTAL	

FOR MORE INFORMATION, PLEASE VISIT: DARLEY.COM

CITY OF HAM LAKE ROAD COMMITTEE NOTES MARCH 18, 2024

The Road Committee met on Monday, March 18, 2024 at 5:00 p.m. Present were Councilmember Gary Kirkeide; Councilmember Jim Doyle; City Engineer Tom Collins; City Engineer Dave Krugler; City Attorney Mark Berglund; and Deputy City Clerk Dawnette Shimek.

1. Potential expansion of the 2024 bituminous overlay project

Engineer Collins stated that the Streets that received a bituminous overlay in 2002 or prior were field evaluated with Public Works Superintendent Witkowski to determine whether reconstruction was warranted or if another bituminous overlay could be completed, similar to the 2023 bituminous overlay of the Streets within Wildwood Park. Engineer Collins recommended that the 2024 bituminous overlay project be expanded to include Idlewood 1st Addition, Idlewood 3rd Addition and 175th Lane NE West of Swedish Drive NE, Wisen's 11th Addition along with McKay Drive NE and Westlund's Creekside. Engineer Collins stated that the 2025 bituminous overlay project will include Ravenwood Estates and Pinger's Plaza Metes and Bounds and 7th Street NE from 168th Avenue NE to 170th Avenue NE. It was the consensus of the Road Committee to recommend to the City Council to expand the 2024 bituminous overlay project per the recommendations of Engineer Collins.

2. Revolving Street Fund projections

Engineer Collins summarized the 5-year Revolving Street Fund projections that did not reflect the expansion of the bituminous overlay projects for 2024 or 2025, which showed a 2028 deficit of 2.5 million dollars. Engineer Collins summarized a revised 5-year Revolving Street Fund projections that included the bituminous overlay expansion, which showed a 2028 surplus of \$700,000. Engineer Collins stated that the projections did not include any sand and gravel Street upgrades.

3. Potential fiscal year 2026 (July 2025-June 2026) MnDOT Local Partnership Program grant applications

Engineer Collins stated that the MnDOT solicitation announcement for the fiscal year 2026 Local Partnership Program (LPP) grant is anticipated to be in early April, with project proposals anticipated to be due late May. Engineer Collins stated that the likely grant amount is anticipated to be one-million dollars, similar to the fiscal year 2025 solicitation. Engineer Collins summarized two projects that could be submitted for grant funding, with the first project being construction of the 162nd Lane NE and Buchanan Street NE backage road in the southwest corner of Constance Boulevard NE and Highway 65 NE and the second project being the extension of Central Avenue NE from 177th Avenue NE to 181st Avenue NE.

Engineer Collins stated that the Council previously approved directing the City Attorney to negotiate 162nd Street NE and Buchanan Street NE land acquisitions of roadway, drainage and utility easements acquisition from the 1222 Constance Boulevard NE parcel and the 16339 Buchanan Street NE parcel. Attorney Berglund stated that a meeting is anticipated to be facilitated within three weeks with the owner of 17-32-23-24-0014, and that based on prior correspondence with the property owner that eminent domain may be required. Councilmember Doyle stated that

the use of eminent domain by Attorney Berglund should be approved. Attorney Berglund stated that the eminent domain procedure could take up to one-year. Engineer Collins stated that construction could not commence prior to July 1, 2025, and that there was a one-year window from there for commencement so one year for acquisitions would not impact the timeframe for construction.

Engineer Collins stated that the extension of Central Avenue NE from 177th Avenue NE to 181st Avenue NE traverses thru the 05-32-23-12-0001 and 05-32-23-13-0001 parcels. Engineer Collins stated that the property owner has agreed to dedicate the necessary right-of-way and drainage and utility easements for the extension, and displayed the alignment exhibit of the property owner. Engineer Collins stated that a LPP grant application would need to include removal of 177th Avenue NE between Central Avenue NE and Highway 65 NE.

4.14

Councilmember Doyle stated that there have been some serious automobile crashes in the vicinity of Central Avenue NE and Highway 65 NE, and that the 162nd Lane NE and Buchanan Street NE backage road was higher priority based on safety. It was the consensus of the Road Committee to recommend to the City Council to authorize the City Engineer to prepare the fiscal year 2026 LPP grant application for construction of the 162nd Lane NE and Buchanan Street NE backage road.

Proposed non-standard 901 Bunker Lake Boulevard NE cul-de-sac

Engineer Collins displayed a proposed cul-de-sac for developing the 901 Bunker Lake Boulevard NE parcel into nine residential lots. Engineer Collins stated that the cul-de-sac was larger than standard cul-de-sacs, with stormwater treatment being proposed in the center. Engineer Collins stated that the City Attorney opinion was that the proposed cul-de-sac should be allowed because it exceeded the City's minimum requirements. It was the consensus of the Road Committee to recommend to the City Council to approve the proposed cul-de-sac.

5. 14350 Highway 65 NE proposed development and MSA 143rd Avenue NE upgrade requirements

Engineer Collins stated that a concept plan had been received for one of the proposed commercial lots associated with the proposed development of the 14350 Highway 65 NE parcel. Engineer Collins stated that the 14350 Highway 65 NE commercial development is anticipated to be in two phases, with the first being a cul-de-sac approximately 350 feet west of Highway 65 NE right-of-way and the second being an extension of Lincoln Street NE to the north/northwest to the west property line. Engineer Collins stated that preliminary plat approval will be required for the entire parcel, and that platting could be in phases. Engineer Collins stated that a sketch plan has not been received for the commercial development, so he could not comment on whether upgrades are being proposed to 143rd Avenue NE that is not constructed to a commercial standard or whether a west-bound right-turn Lane was being proposed. It was the consensus of the Road Committee that the developer will be responsible for the upgrade of 143rd Avenue NE adjacent to the development, including construction of a west-bound right-turn Lane at the cul-de-sac and that there may be additional requirements with future Sketch Plan approval.

2024 MSA Funds allotment

Engineer Collins stated that the MnDOT state aid funds construction allotment had increased by \$75,913, from \$831,217 to \$907,130.

7. Available mileage for Municipal State Aid designation

Engineer Collins stated that the City has 0.39 miles available for Municipal State Aid (MSA) designation per the 2023 Certification of Mileage, and that 0.02 miles of that were needed for the revised Central Avenue alignment between 177th Avenue and 181st Avenue. Engineer Collins stated that MnDOT has approved preliminary MSA system revision request of the combined 0.37-mile of Aberdeen Street from Constance Boulevard to 165th Avenue and 165th Avenue from Aberdeen Street to Highway 65. It was the consensus of the Road Committee to recommend to the City Council to approve the MSA designation of Aberdeen Street NE and 165th Avenue NE by Resolution.

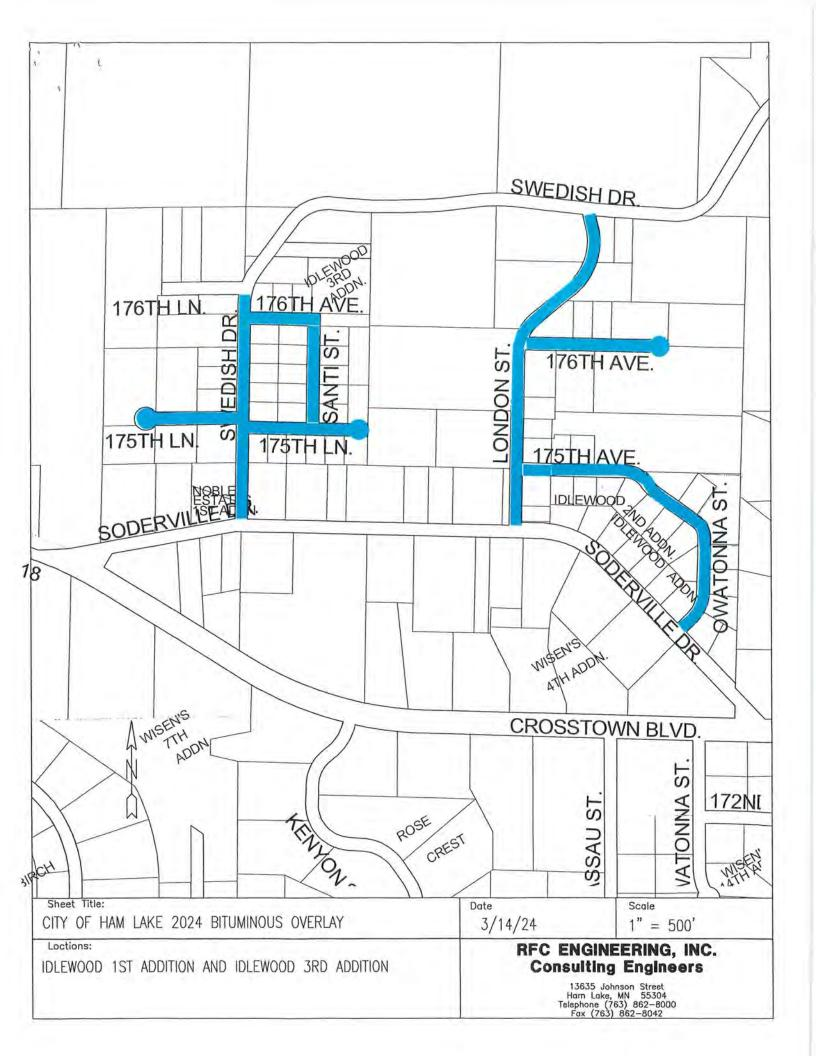
8. Trunk Highway 65 interchange preliminary design study

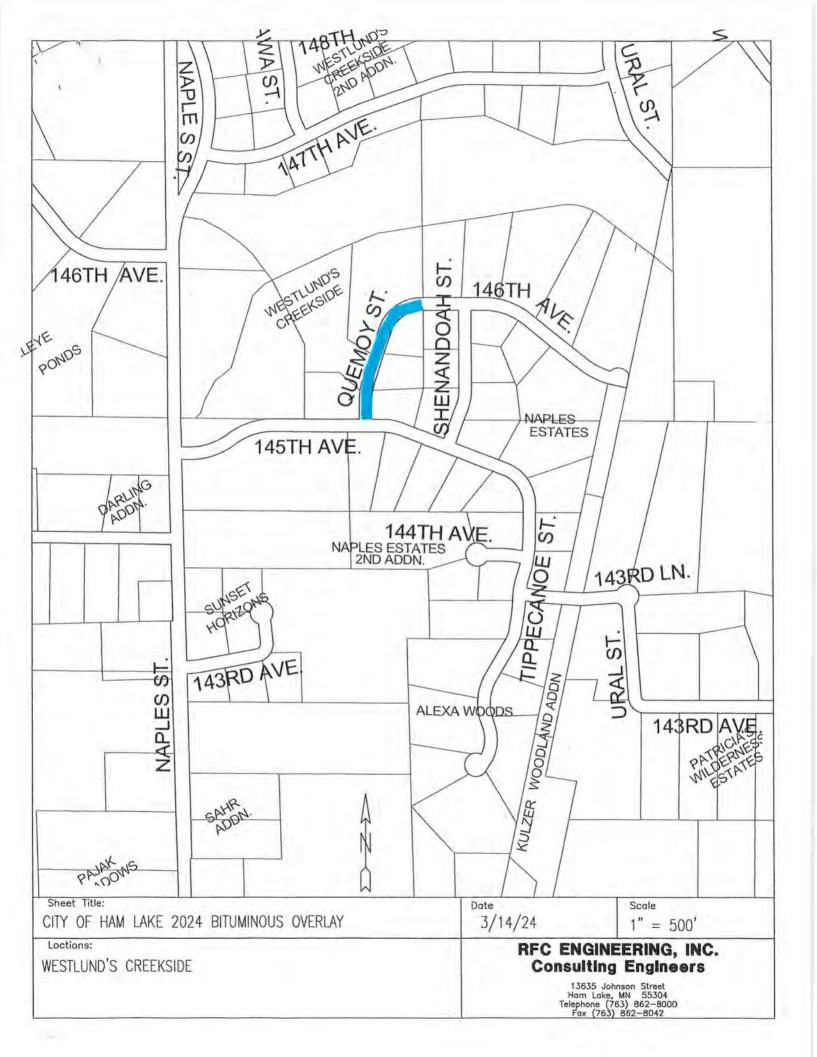
Engineer Collins stated that the Anoka County Highway Department is soliciting proposals for completion of the preliminary design study. Engineer Collins stated that that County will be awarding the contract in May. Engineer Collins stated that MnDOT approval of the preliminary design study is anticipated by October 2025.

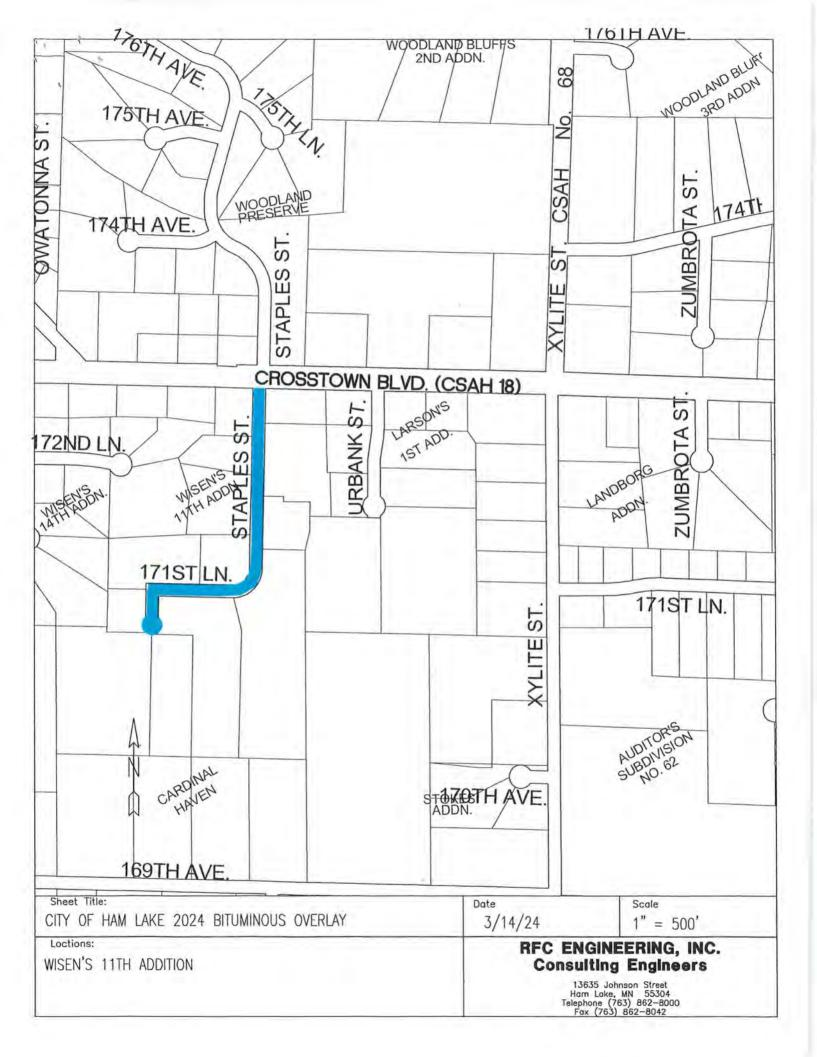
9. Driveway culvert permits

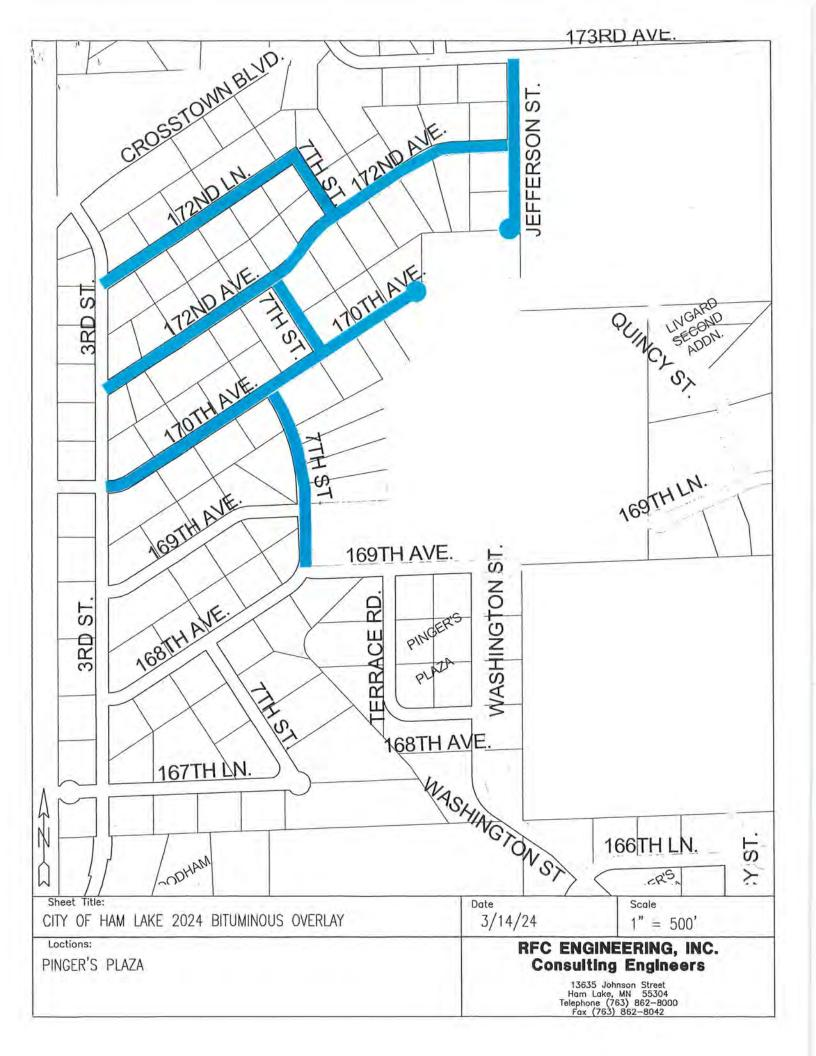
Councilmember Kirkeide stated that there was prior Road Committee discussion in 2020 and 2023 regarding Driveway culvert permitting, and that a draft permit was to be discussed at a subsequent Road Committee meeting. Councilmember Kirkeide inquired as to the status of the draft permit. Engineer Collins stated that Public Works Superintendent Witkowski is gathering information for the draft permit. Councilmember Doyle stated that this needs to be completed sooner than later, individual Driveway culvert policies will be before the City Council.

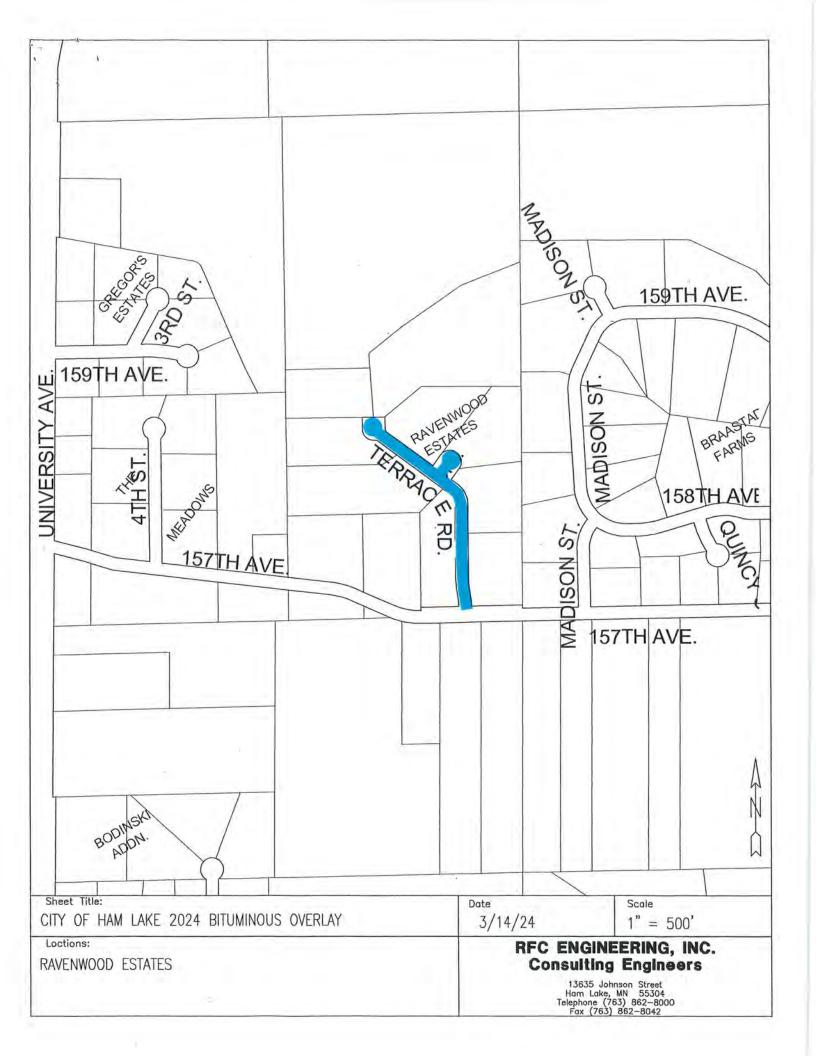












POTENTIAL 2024 BITUMINOUS OVERLAY PROJECT ADD ON LOCATIONS

PINGER'S PLAZA

ITEM NUMBER	ITEM DESCRIPTION	UNIT	EST. QTY.	UNIT PRICE	TOTAL
2021.503	MOBILIZATION	L.S.	1	\$10,320.25	\$10,320.25
2232.501	6-FOOT WIDE EDGE MILL BITUMINOUS SURFACE	S.Y.	431	\$1.05	\$452.48
2331.604	MILL BITUMINOUS SURFACE	S.Y.	22,783	\$0.77	\$17,543.04
2501.609	HAUL BITUMINOUS PAVEMENT RECLAMATION	C.Y.	925	\$6.72	\$6,214.37
2360,501	TYPE SPWEA240C WEARING COURSE MIXTURE	TON	2,757	\$93.10	\$256,654.63
2357,502	BITUMINOUS MATERIAL FOR TACK COAT	S.Y.	22,783	\$0.28	\$6,379.29
	TOTAL				\$297,564,05

MCKAY DE

ITEM NUMBER	ITEM DESCRIPTION	UNIT	EST. QTY.	PRICE	TOTAL
2021.503	MOBILIZATION	L.S.	1	\$4,403.03	\$4,403.03
2232,501	6-FOOT WIDE EDGE MILL BITUMINOUS SURFACE	S.Y.	68	\$1,05	\$70,93
2331.604	MILL BITUMINOUS SURFACE	S.Y.	9,732	\$0.77	\$7,493.35
2501.609	HAUL BITUMINOUS PAVEMENT RECLAMATION	C.Y.	392	\$6.72	\$2,632,66
2360.501	TYPE SPWEA240C WEARING COURSE MIXTURE	TON	1,178	\$93.10	\$109,627.75
2357.502	BITUMINOUS MATERIAL FOR TACK COAT	S.Y.	9,732	\$0.28	\$2,724.86
	TOTAL				\$126,952.58

IDLEWOOD ADDITION

ITEM NUMBER	ITEM DESCRIPTION	UNIT	EST. QTY.	UNIT PRICE	TOTAL
2021.503	MOBILIZATION	L.S.	1	\$4,872.88	\$4,872.88
2232.501	6-FOOT WIDE EDGE MILL BITUMINOUS SURFACE	S.Y.	217	\$1.05	\$227.64
2331.604	MILL BITUMINOUS SURFACE	S.Y.	10,756	\$0.77	\$8,282.23
2501.609	HAUL BITUMINOUS PAVEMENT RECLAMATION	C.Y.	437	\$6.72	\$2,936.35
2360.501	TYPE SPWEA240C WEARING COURSE MIXTURE	TON	1,301	\$93.10	\$121,169.02
2357.502	BITUMINOUS MATERIAL FOR TACK COAT	S.Y.	10,756	50.28	\$3,011.72
	TOTAL			-	5140,499.84

IDLEWOOD 3RD ADDITION

ITEM NUMBER	ITEM DESCRIPTION	UNIT	EST, QTY,	UNIT PRICE	TOTAL
2021,503	MOBILIZATION	L.S.	1	\$3,244.44	\$3,244.44
2232,501	6-FOOT WIDE EDGE MILL BITUMINOUS SURFACE	5.Y.	245	\$1.05	\$257.04
2331.604	MILL BITUMINOUS SURFACE	S.Y.	7,152	\$0.77	\$5,506.83
2501.609	HAUL BITUMINOUS PAVEMENT RECLAMATION	C.Y.	293	\$6.72	\$1,971.16
2360.501	TYPE SPWEA240C WEARING COURSE MIXTURE	TON	865	\$93.10	\$80,564.99
2357.502	BITUMINOUS MATERIAL FOR TACK COAT	S.Y.	7,152	\$0.28	\$2,002.49
	TOTAL				\$93,546.95

POTENTIAL 2024 BITUMINOUS OVERLAY PROJECT ADD ON LOCATIONS

173RD LANE W OF SWEDISH DRIVE

ITEM NUMBER	ITEM DESCRIPTION	UNIT	EST. QTY,	UNIT	TOTAL
2021.503	MOBILIZATION	L.S.	-1-	\$620.71	\$620,71
2232.501	6-FOOT WIDE EDGE MILL BITUMINOUS SURFACE	S.Y.	181	\$1.05	\$190.54
2331,604	MILL BITUMINOUS SURFACE	S.Y.	1,355	\$0,77	\$1,043.35
2501.609	HAUL BITUMINOUS PAVEMENT RECLAMATION	C.Y.	59	\$6.72	\$398.68
2360.501	TYPE SPWEA240C WEARING COURSE MIXTURE	TON	164	\$93.10	\$15,264.26
2357.502	BITUMINOUS MATERIAL FOR TACK COAT	S.Y.	1,355	\$0.28	\$379.40
	TOTAL				\$17,896.95

WESTLUND'S CREEKSIDE

ITEM NUMBER	ITEM DESCRIPTION	UNIT	EST. QTY.	UNIT PRICE	TOTAL
2021.503	MOBILIZATION	L.S.	1	\$1,027.18	\$1,027.18
2232,501	6-FOOT WIDE EDGE MILL BITUMINOUS SURFACE	S.Y.	35	\$1.05	\$37,10
2331,604	MILL BITUMINOUS SURFACE	S.Y.	2,268	\$0.77	\$1,746.63
2501,609	HAUL BITUMINOUS PAVEMENT RECLAMATION	C.Y.	92	\$6.72	\$617.31
2360,501	TYPE SPWEA240C WEARING COURSE MIXTURE	TON	274	\$93.10	\$25,553.25
2357,502	BITUMINOUS MATERIAL FOR TACK COAT	S.Y.	2,268	\$0.28	\$635.14
	TOTAL				\$29,616.61

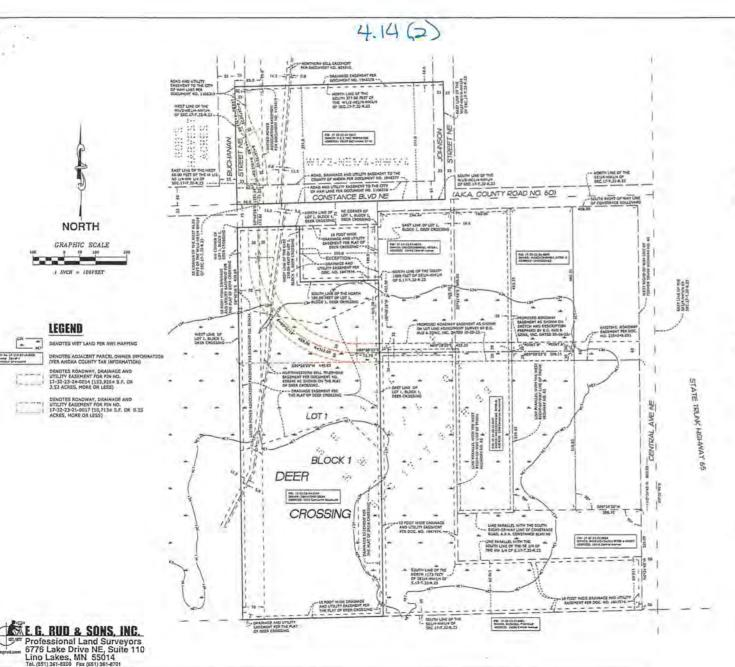
RAVENWOOD ESTATES

ITEM NUMBER	ITEM DESCRIPTION	UNIT	EST. QTY.	UNIT PRICE	TOTAL
2021,503	MOBILIZATION	L.S.	1	\$1,738.49	\$1,738.49
2232,501	6-FOOT WIDE EDGE MILL BITUMINOUS SURFACE	S.Y.	351	\$1.05	\$368.48
2331.604	MILL BITUMINOUS SURFACE	S.Y.	3,811	\$0.77	\$2,934.13
2501.609	HAUL BITUMINOUS PAVEMENT RECLAMATION	C.Y.	162	\$6.72	\$1,091.43
2360.501	TYPE SPWEA240C WEARING COURSE MIXTURE	TON	461	\$93.10	\$42,926.34
2357.502	BITUMINOUS MATERIAL FOR TACK COAT	S.Y.	3,811	\$0.28	\$1,066.96
-	TOTAL				\$50,125.82

WISEN'S 11TH ADDITION

ITEM NUMBER	ITEM DESCRIPTION	UNIT	EST. QTY.	UNIT PRICE	TOTAL
2021.503	MOBILIZATION	L.S.	1	\$2,273.04	\$2,273.04
2232.501	6-FOOT WIDE EDGE MILL BITUMINOUS SURFACE	S.Y.	195	\$1.05	\$204.54
2331.604	MILL BITUMINOUS SURFACE	S.Y.	5,008	\$0.77	\$3,856.30
2501.609	HAUL BITUMINOUS PAVEMENT RECLAMATION	C.Y.	206	\$6.72	\$1,384.72
2360.501	TYPE SPWEA240C WEARING COURSE MIXTURE	TON	606	\$93.10	\$56,417.62
2357.502	BITUMINOUS MATERIAL FOR TACK COAT	S.Y.	5,008	\$0.28	\$1,402.29
	TOTAL				\$65,538.50

TOTAL OF RIGHLIGHTED \$474,051.43



SKETCH AND DESCRIPTION

~for~ CITY OF HAM LAKE ~of~ ROADWAY, DRAINAGE AND UTILITY EASEMENT

ROADWAY, DRAINAGE AND UTILITY EASEMENT **DESCRIPTION FOR PIN NO. 17-32-23-24-0014**

Said easement has north of a line described at follows:

Beginning at a point in the east line of said (ac.), block 1, block 1, block between the northeast corner of said (ac.), block 1; thence westerly to a point on the vest line of said (ac) 1, block 1, distant 438.88 lest switterly of the northwest corner of said (ac) 1, block 1, and said line three terminating.

ROADWAY, DRAINAGE AND UTILITY EASEMENT **DESCRIPTION FOR PIN NO. 17-32-23-21-0017**

Said assement lies westerly of a line drawn 33.00 feet easterly of a line described as follows

Beginning at the southeast corner of the West 65.00 test of sald West half of the Northeast Quarter of the Northeast Quarter; thence north along the east line of sald West 64,00 feet of the West 1440 of the Northeast Quarter of the Northeast Quarter, a distance of 77.53 feet; thence northeastering a distance of 144.88 feet along a distance of 77.53 feet; thence northeastering a distance of 144.88 feet along a distance of 144.80 feet along a distance of 144.80 feet along a property of 150 feet 15

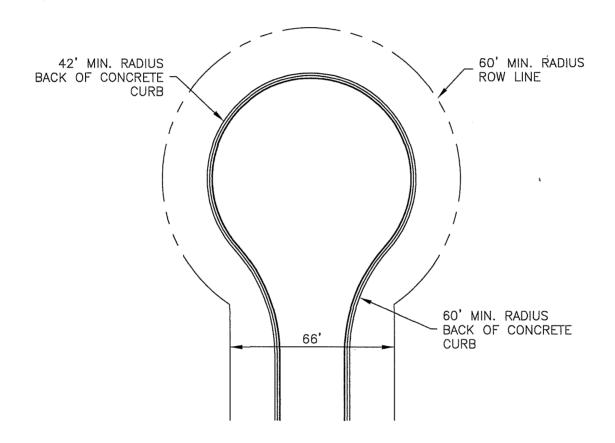
Except for the southerly 60.00 feet and the westerly 33.00 feet thereof.

NOTES

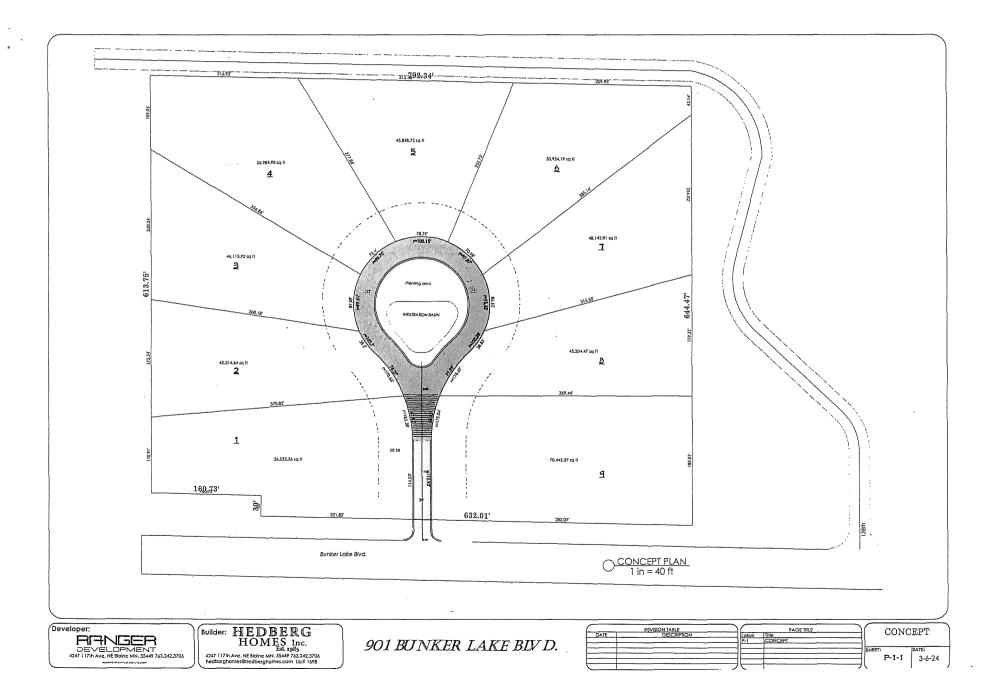
- No field work has been performed by E.G. Rud & Sons, Inc. at this time,
- No field which has been performed by E.G. Rud & Sons, Inc. at Uits Drine. Bearings show has not end knieß controlly datum. Parcel 10 Yumbers: 17-12-23-24-0014 and 17-12-21-21-0017. This survey was prepared without the benefit of Uids wark. Additional easements, restrictions and/or embrances may exist other than these shown hereon. Survey subject to revision your records of a surrent title commitment or an attempt's Gibt subject to revision your records.

Date: 02/28/3074 Literae No. 41578

4.14 (3)



TYPICAL RESIDENTIAL CUL-DE-SAC HL-367A NOT TO SCALE





4.14 (4)

Office (763) 862-8000 Fax (763) 862-8042

April 2, 2024

Dan Erickson Metro District State Aid Engineer Minnesota Department of Transportation Waters Edge 1500 West County Road B2 Roseville, Minnesota 55113

Re: City of Ham Lake MSA designation

Dear Mr. Erickson,

The Ham Lake City Council adopted the attached Resolution No. 24-XX at the April 1st City Council meeting requesting the following revisions to the MSA route designations:

Addition of the following:

- Aberdeen Street from Constance Boulevard (County Road 60) to 165th Avenue (0.26 miles)
- 165th Avenue from Aberdeen Street to Trunk Highway 65 (0.11 miles)

The proposed designation of Aberdeen Street and 165th Avenue is shown on the attached exhibit. The City of Ham Lake had 0.39 miles available to designate as MSA prior to the above requested change. The above requested changes would leave 0.02 miles as available for future MSA designation. The Needs and 2024 Certification of Mileage will be updated after approval is received for the proposed revisions to the MSA routes.

Please contact me if you have any questions. Thanks.

Sincerely,

RFC Engineering, Inc.

Tom Collins, PE Ham Lake City Engineer

attachment

cc: Bill Lanoux

cc: Denise Webster, City of Ham Lake

cc: 2406.008

cc: 2402 correspondence

RESOLUTION NO. 24-XX

RESOLUTION ESTABLISHING MUNICIPAL STATE AID STREETS

WHEREAS, it appears to the City Council of the City of Ham Lake that the streets hereinafter described would be designated Municipal State Aid Streets under the provisions of Minnesota Laws of 1967 Chapter 162:

WHEREAS, the City of Ham Lake has 0.39 miles available to designate as Municipal State Aid Streets,

NOW, THEREFORE, BE IT RESOLVED by the City Council of the City of Ham Lake that the roads described as follows, to wit:

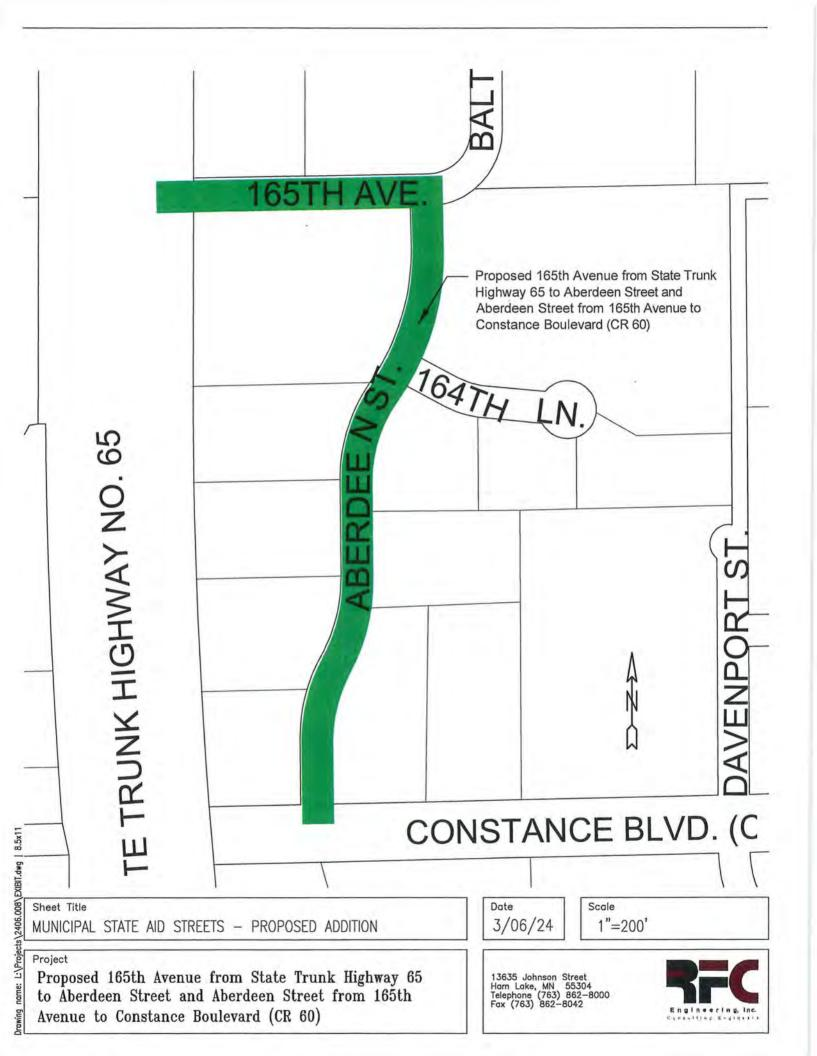
Aberdeen Street from Constance Boulevard (County Road 60) to 165th Avenue (0.26 miles) 165th Avenue from Aberdeen Street to Trunk Highway 65 (0.11 miles)

be and hereby are established, located and designated Municipal State Aid Streets of Ham Lake, subject to the approval of the Commissioner of Transportation of the State of Minnesota.

BE IT FURTHER RESOLVED, that the City Clerk is hereby authorized and directed to forward two certified copies of this Resolution to the Commissioner of Transportation for consideration, that upon approval of the designation of said roads or portions thereof, that the designated roads be constructed, improved and maintained as Municipal State Aid Streets of the City of Ham Lake, to be numbered and known as Municipal State Aid Streets.

Adopted by unanimous vote of the Ham Lake City Council this 1st day of April, 2024.

	Brian Kirkham, Mayor			
Denise Webster, City Clerk	4			



Denise Webster

7.

From:

Eddington, Julie A. <JEddington@Kennedy-Graven.com>

Sent:

Monday, March 25, 2024 1:22 PM

To:

Denise Webster

Cc:

Eddington, Julie A.; Gerdts, Ellen G.

Subject:

St. Francis Senior Living Project

You don't often get email from jeddington@kennedy-graven.com. Learn why this is important

Caution: This email originated outside our organization; please use caution.

Good afternoon Ms. Webster,

As you may know, a non-profit has been given permission to build a senior living facility in the City of St. Francis. The plan is to have several cities issue four different bond issues in the amount of \$10,000,000. The cities St. Francis, Nowthen, and Fairmont have agreed to issue tax-exempt bonds for the project. We need one additional city to issue bonds.

If you don't plan on issuing bonds for your own purposes this year, would you consider issuing conduit bonds for the St. Francis project?

Each city that issues one of the conduit bonds will receive a fee of \$50,000. If you are interested in this, please let me know and I can provide a memo for you providing more detail. The bonds would be conduit bonds, which means that the bonds will not impact your credit rating.

Thank you

Julie Eddington Kennedy & Graven, Chartered 150 South Fifth Street, Suite 700 Minneapolis, MN 55402-1299 Cell Phone 651-341-9685 Office Phone 612-337-9213 Fax 612-337-9310 jeddington@kennedy-graven.com

To the extent the preceding correspondence and or any attachment is a written tax advice communication, it is not a full "covered opinion." Accordingly, this advice is not intended and cannot be used for the purpose of (1) avoiding penalties that may be imposed under the Internal Revenue Code of 1986, as amended, or (2) promoting, marketing, or recommending to another party any matters addressed herein.

This message (including any attachments) is from a law firm and may contain confidential client information or an attorney-client communication that is confidential and privileged by law. The information is intended only for the use of the individual or entity to whom it is addressed. If you are not the addressee or the employee or agent responsible to deliver this e-mail to its intended recipient, please delete this message (and any attachments) without any review, distribution, or copying and notify the sender of the inadvertent transmission.